

Lower Thames Crossing

Pre-Consultation Scheme Assessment Report Volume 3: Identification and Description of Shortlist Routes Section 8: Appendices Part 3 of 5

Lower Thames Crossing Route Consultation 2016

Appendix 3.5 Route 2 Plan and Profile Drawings

Route 2	Layout	Plan
---------	--------	------

Route 2 Plan and Profile Sheet 1 of 10

Route 2 Plan and Profile Sheet 2 of 10

Route 2 Plan and Profile Sheet 3 of 10

Route 2 Bored Tunnel Plan and Profile Sheet 4 of 10

Route 2 Bored Tunnel Plan and Profile Sheet 5 of 10

Route 2 Bored Tunnel Plan and Profile Sheet 6 of 10

Route 2 Plan and Profile Sheet 7 of 10

Route 2 plan and profile Sheet 8 of 10

Route 2 Plan and Profile Sheet 9 of 10

Route 2 Plan and Profile Sheet 10 of 10

Route 2 Immersed Tunnel Plan and Profile Sheet 4 of 10

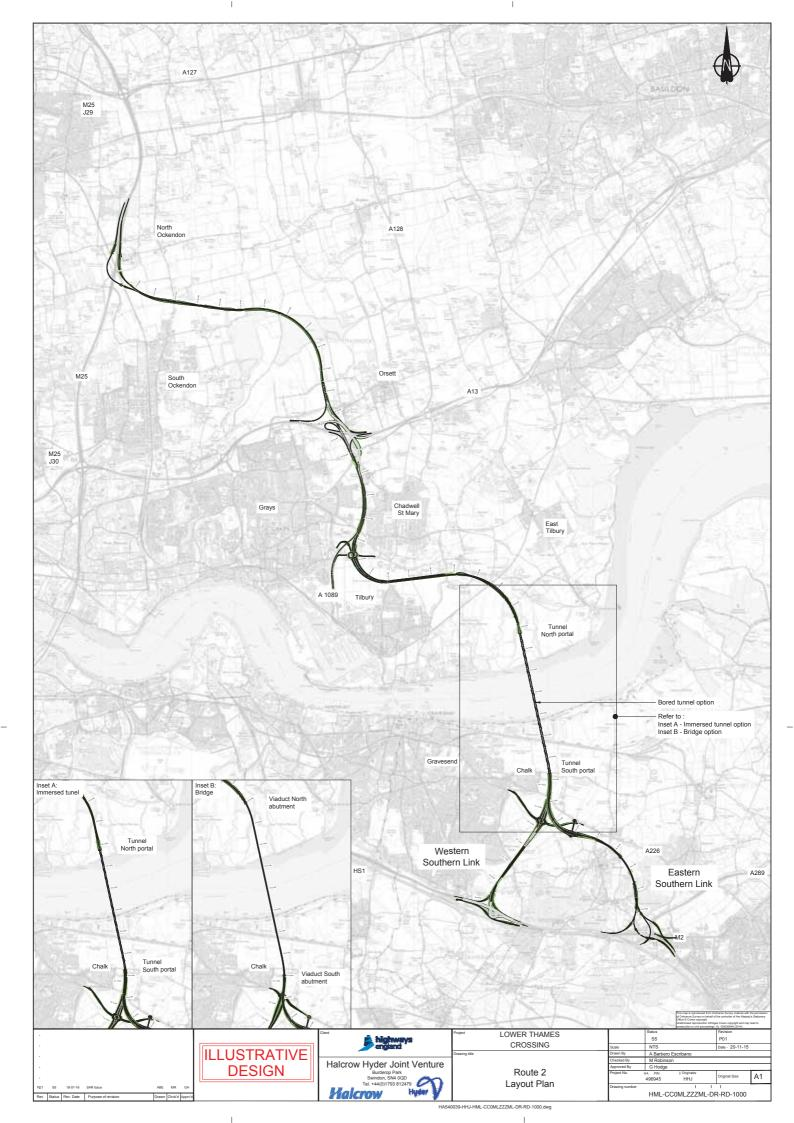
Route 2 Immersed Tunnel Plan and Profile Sheet 5 of 10

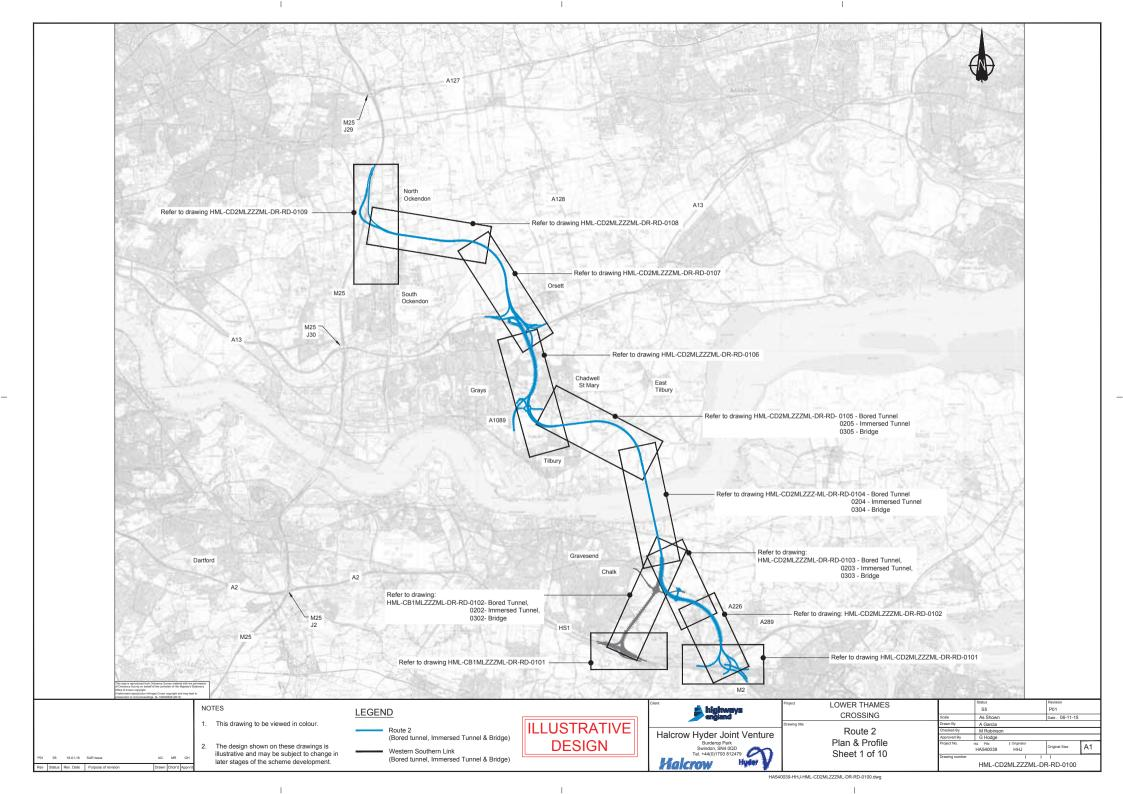
Route 2 Immersed Tunnel Plan and Profile Sheet 6 of 10

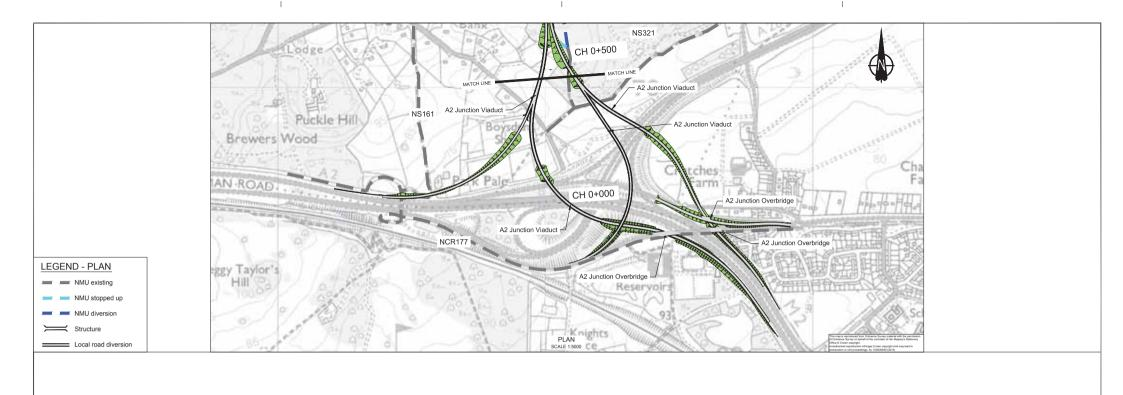
Route 2 Bridge Plan and Profile Sheet 4 of 10

Route 2 Bridge Plan and Profile Sheet 5 of 10

Route 2 bridge plan and profile Sheet 6 of 10

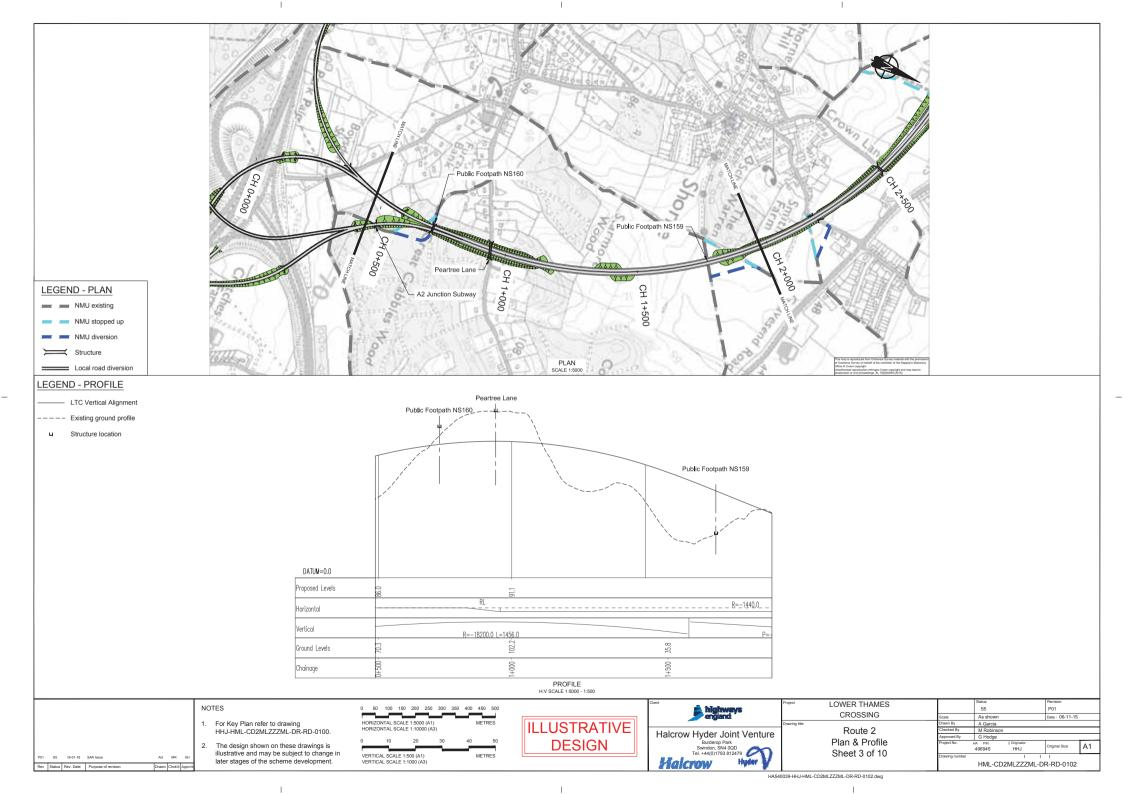


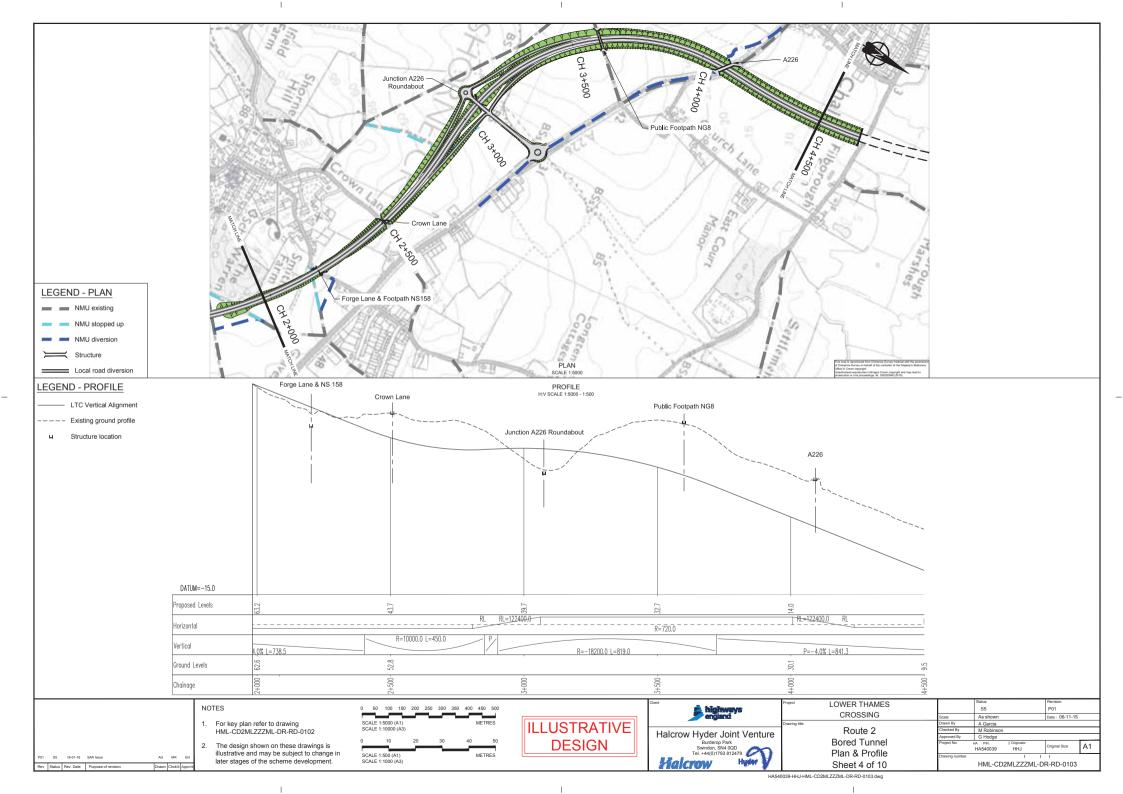


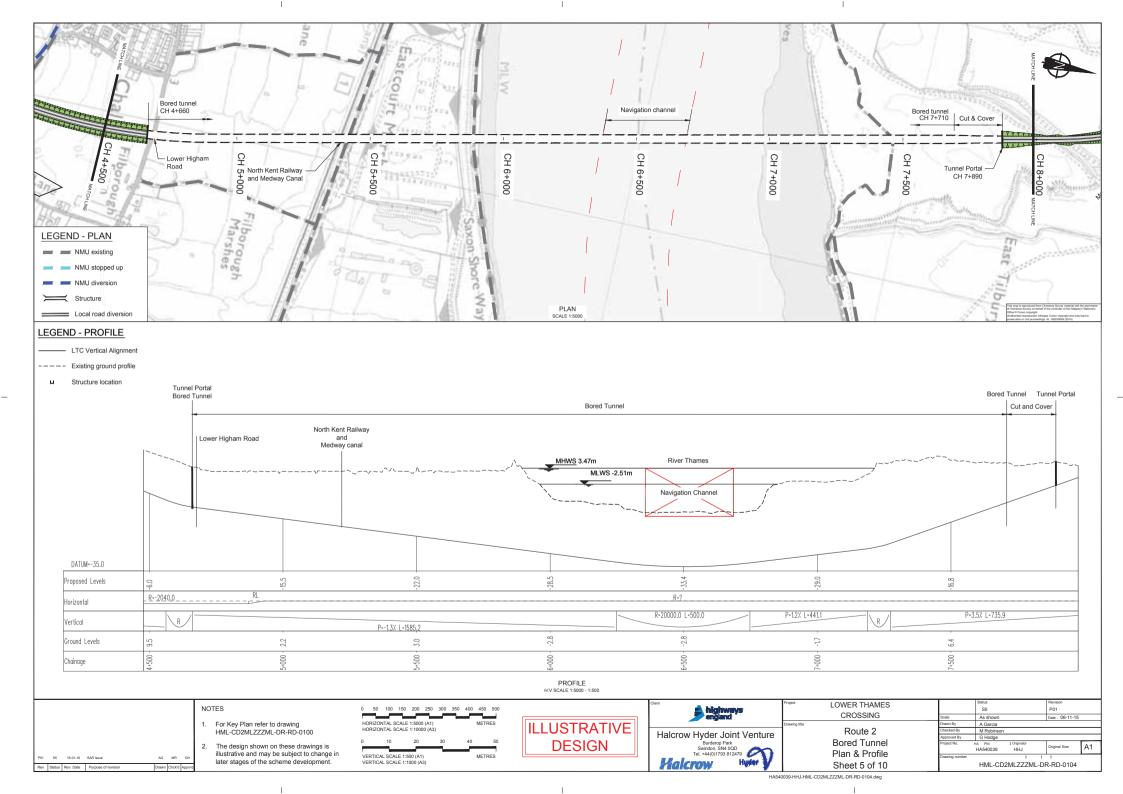


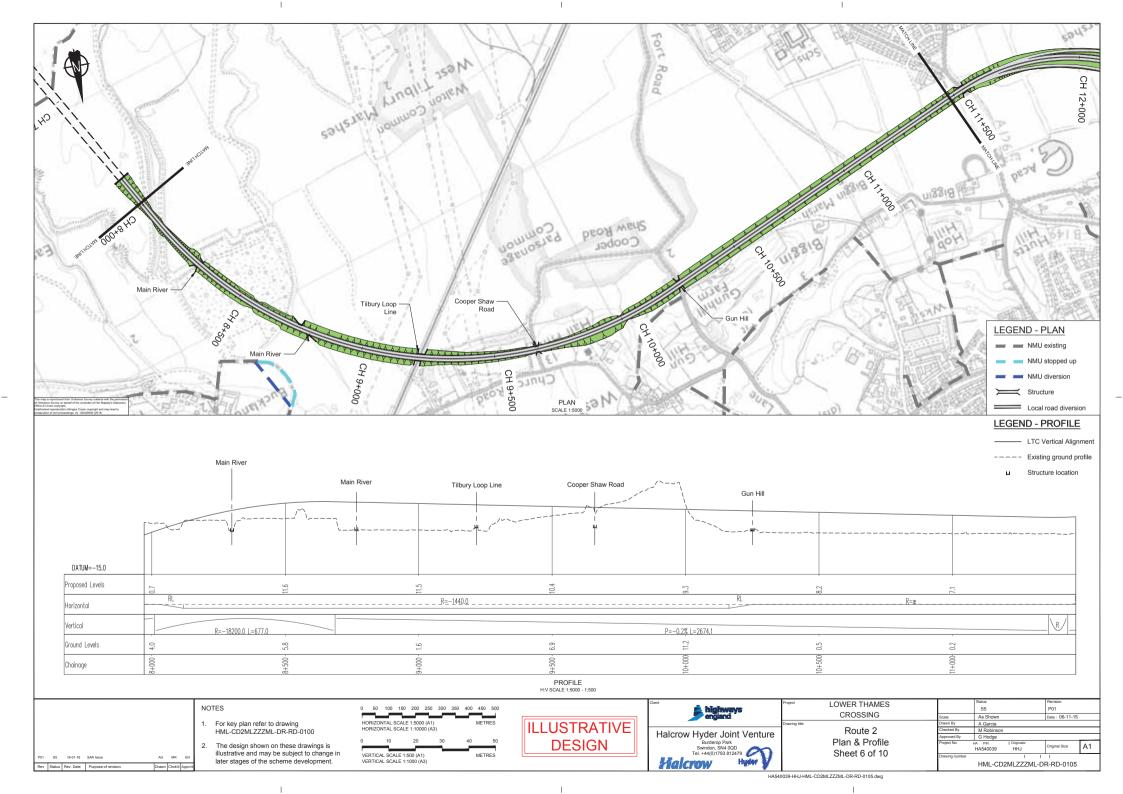
LOWER THAMES NOTES 0 50 100 150 200 250 300 350 400 450 500 S5 P01 CROSSING HORIZONTAL SCALE 1:5000 (A1) HORIZONTAL SCALE 1:10000 (A3) As shown 1. For key plan refer to drawing ILLUSTRATIVE Route 2 M Robinson G Hodge HML-CD2MLZZZML-DR-RD-0100 Halcrow Hyder Joint Venture Burderop Park Swindon, SN4 0QD Tel. +44(0)1793 812479 Plan & Profile **DESIGN** 2. The design shown on these drawings is A1 illustrative and may be subject to change in Sheet 2 of 10 later stages of the scheme development. HML-CD2MLZZZML-DR-RD-0101

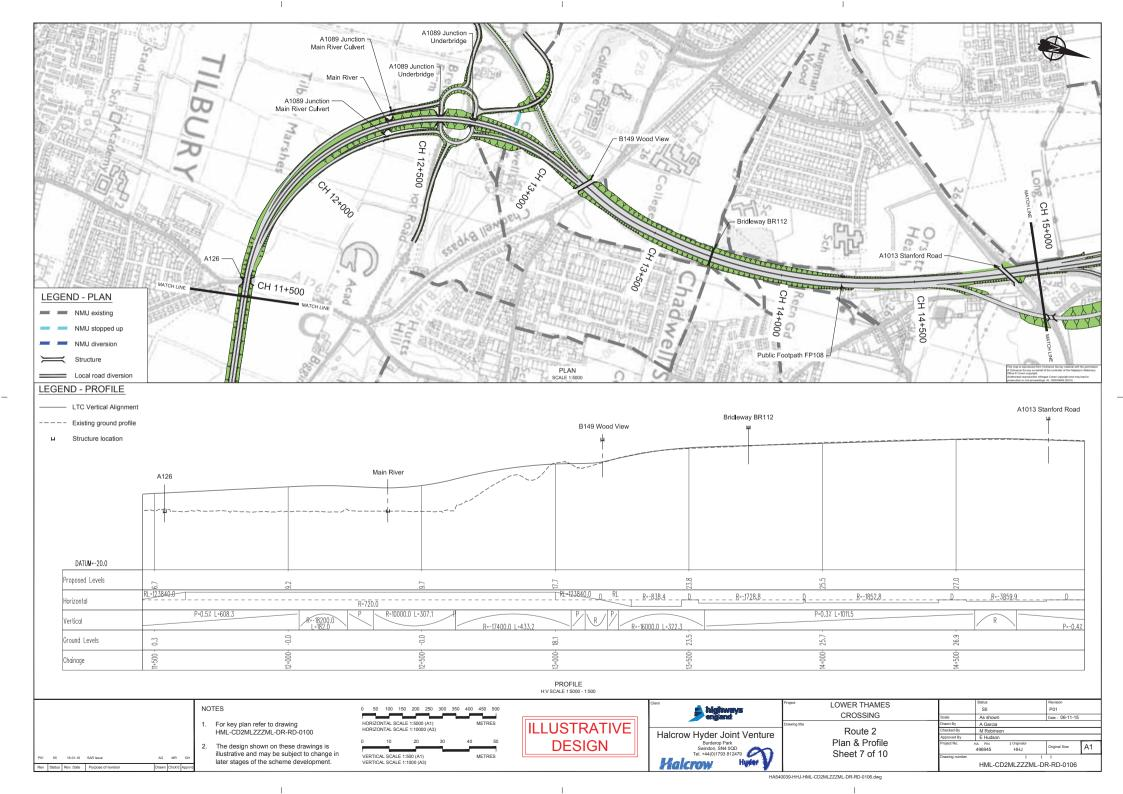
HA540039-HHJ-HML-CD2MLZZZML-DR-RD-0101.dwg

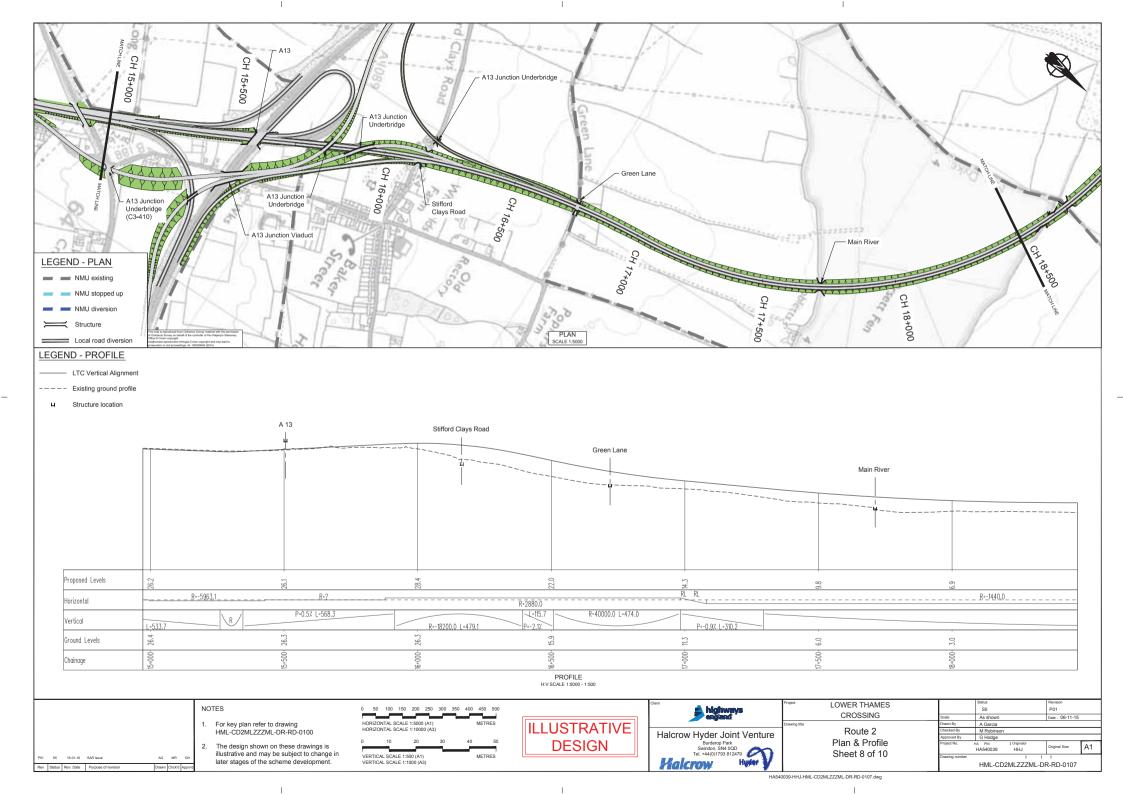


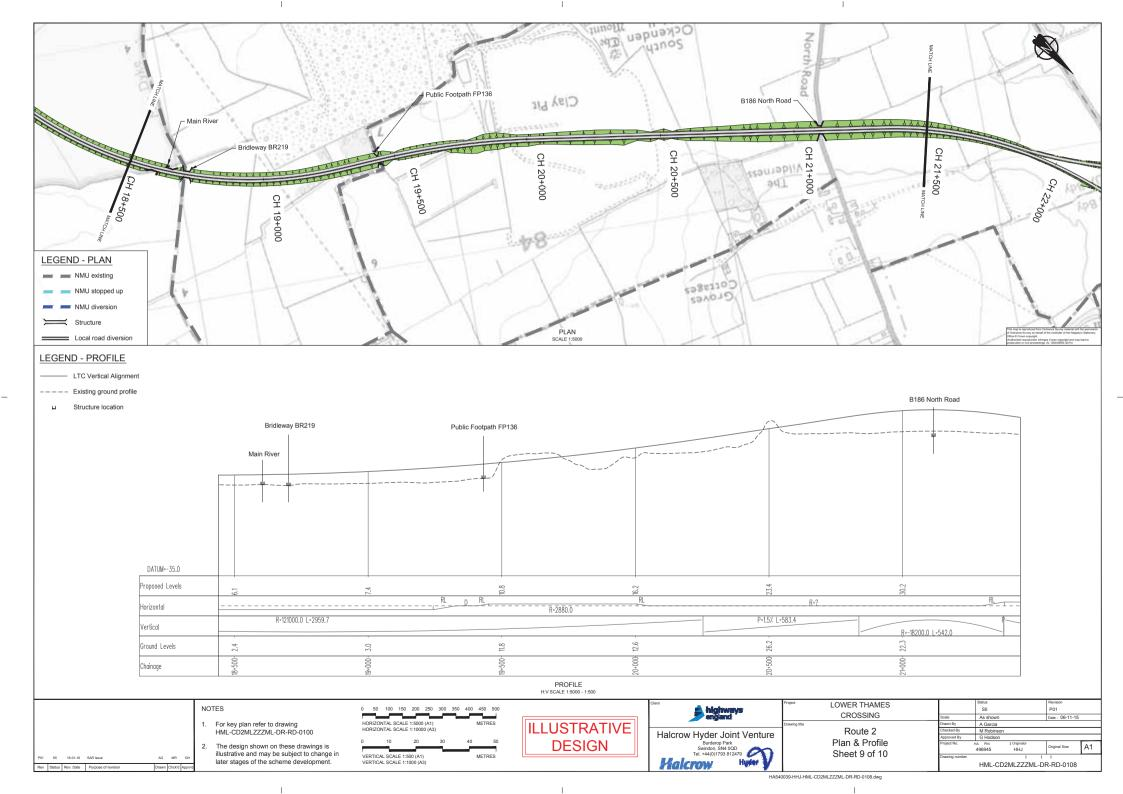


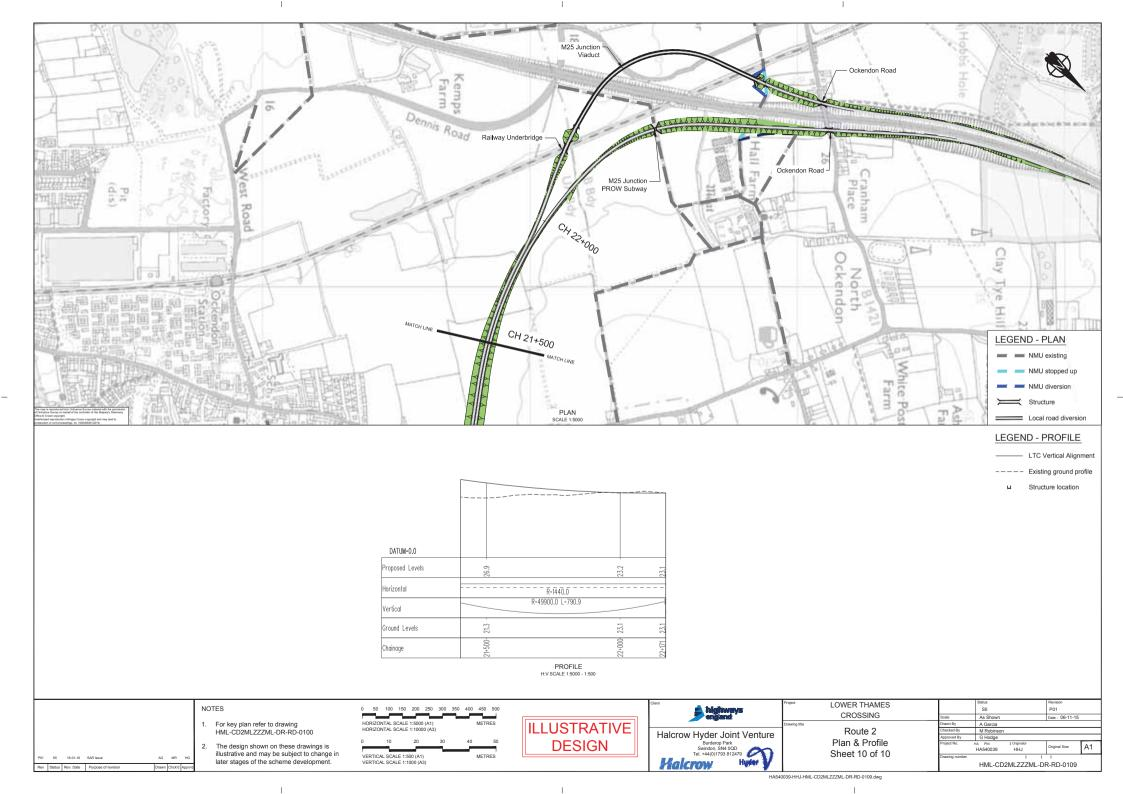


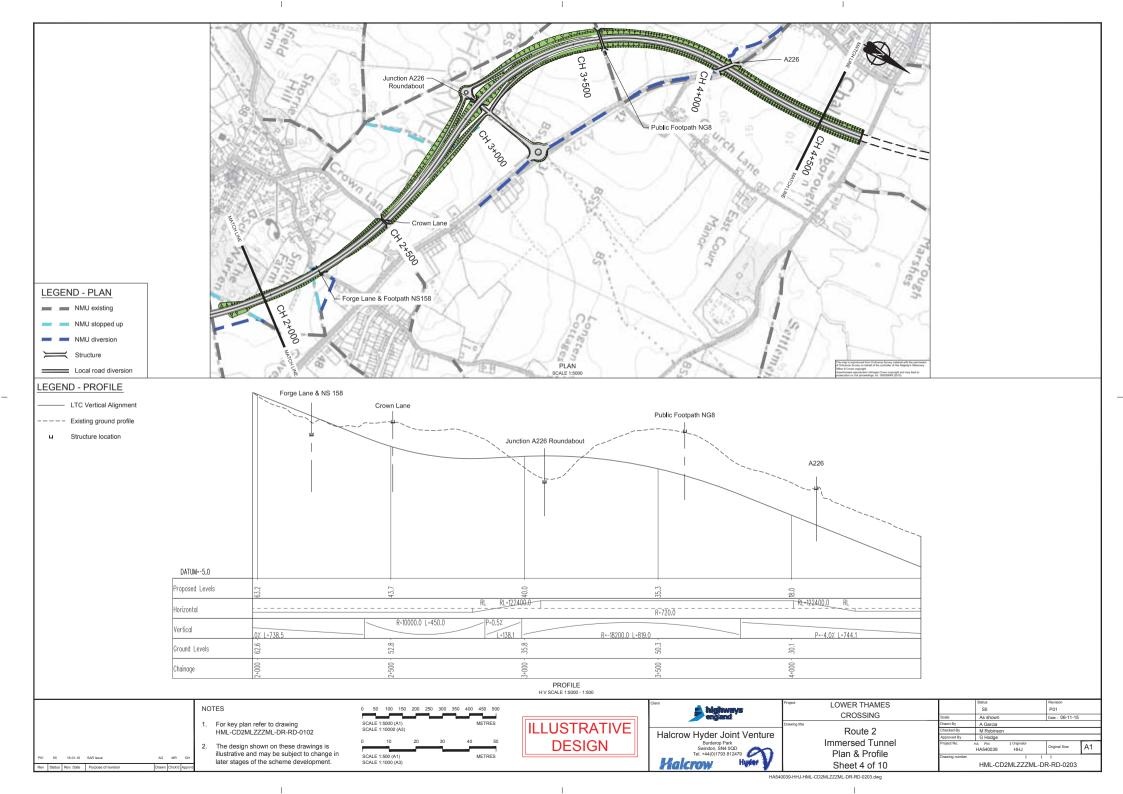


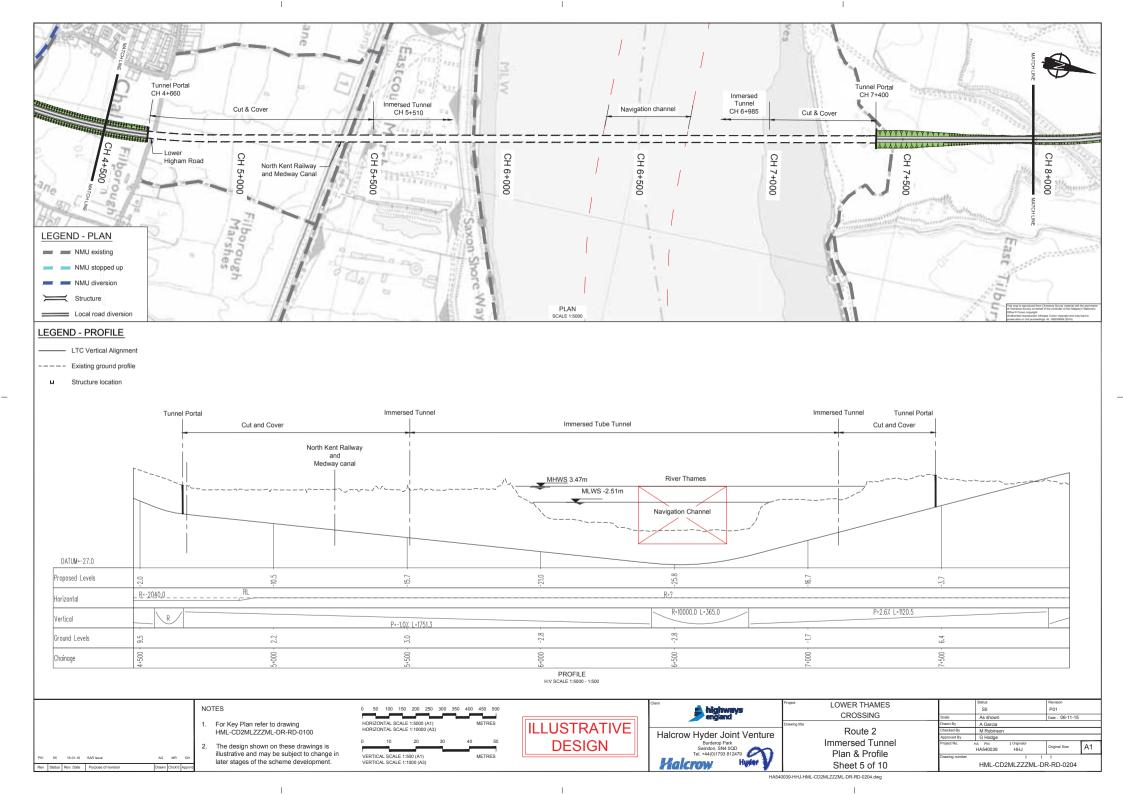


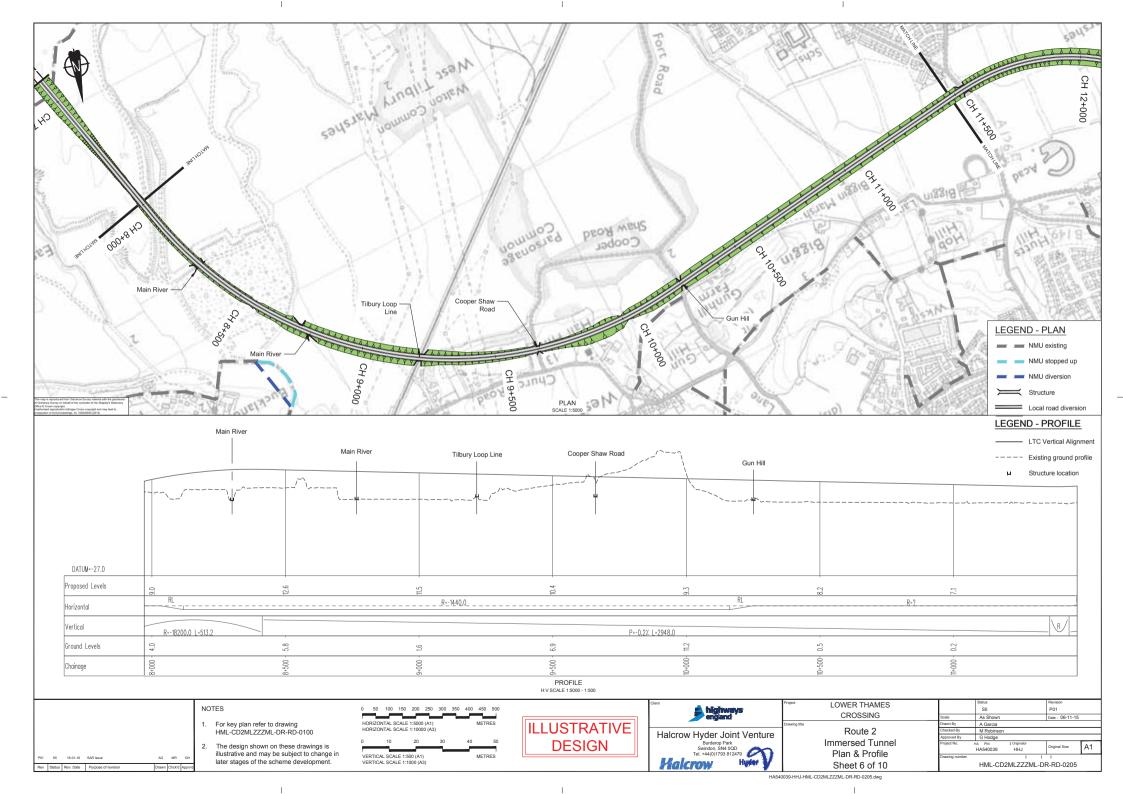


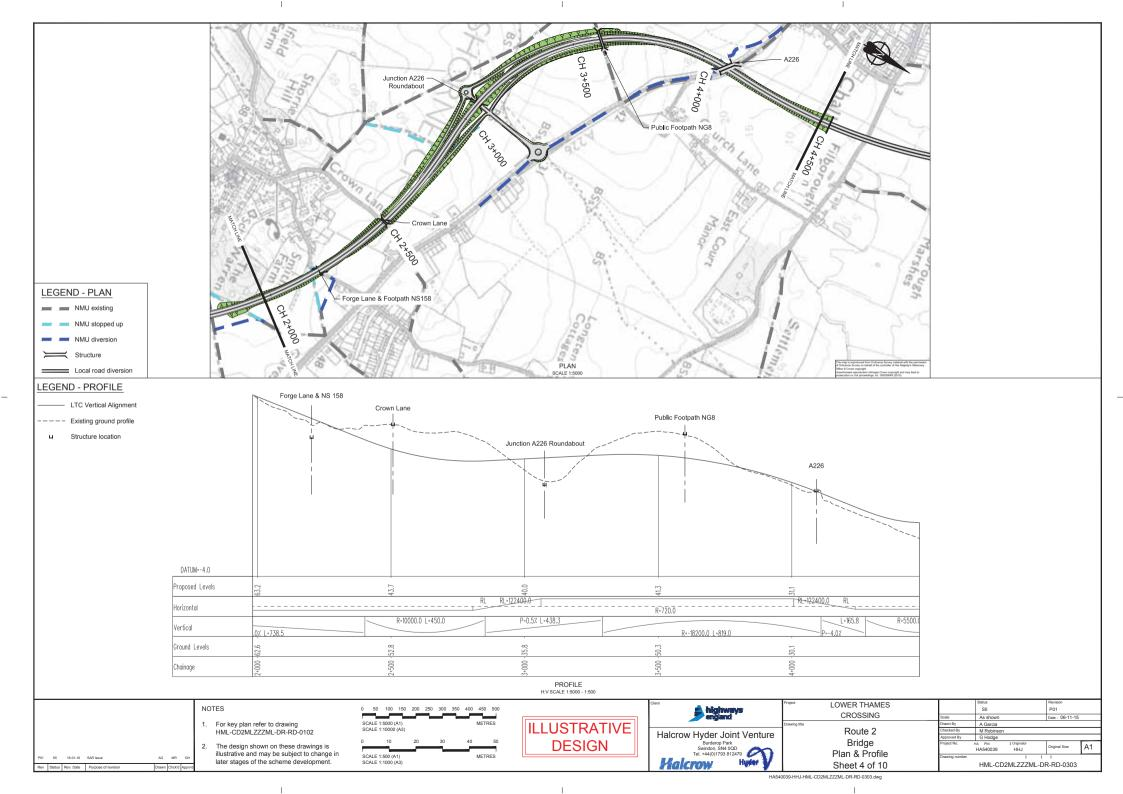


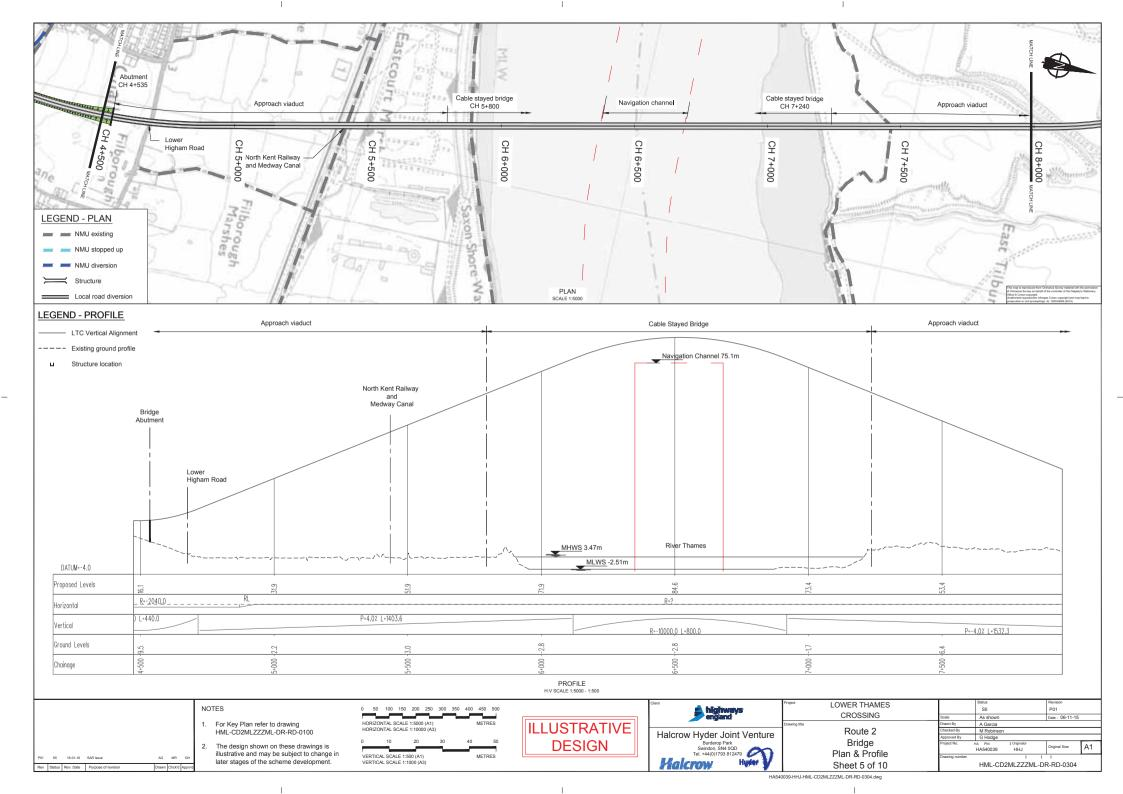


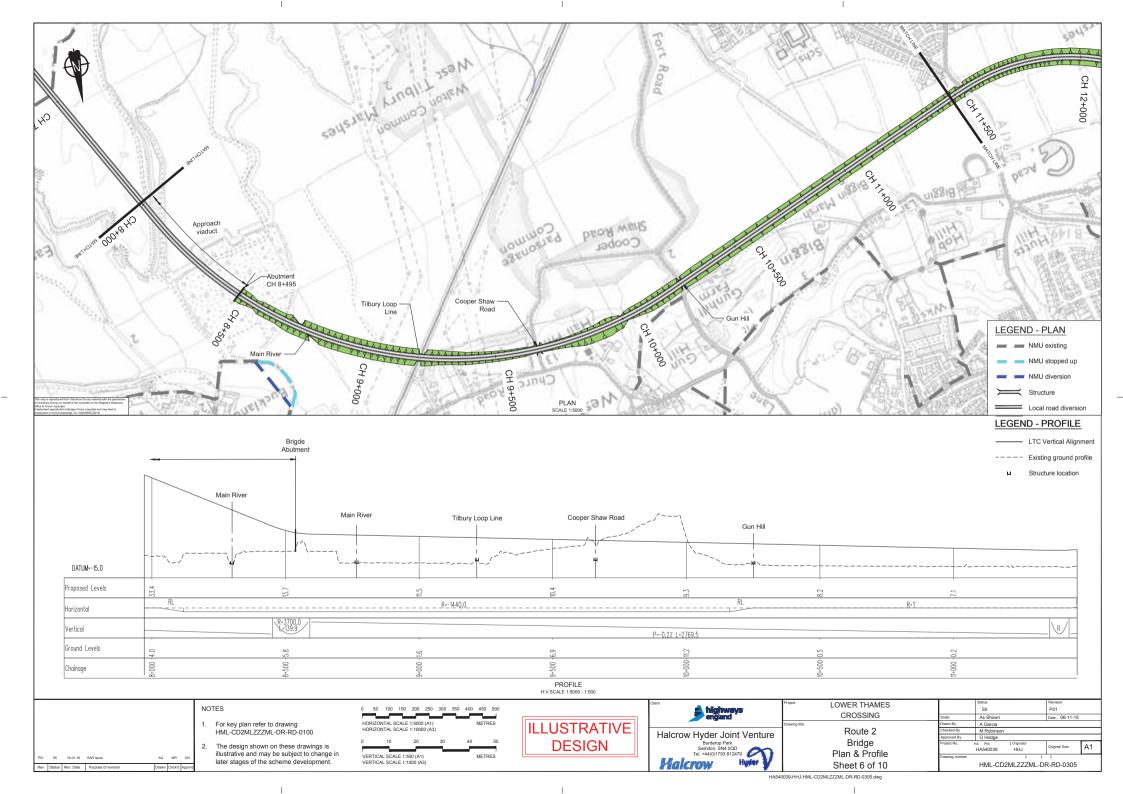












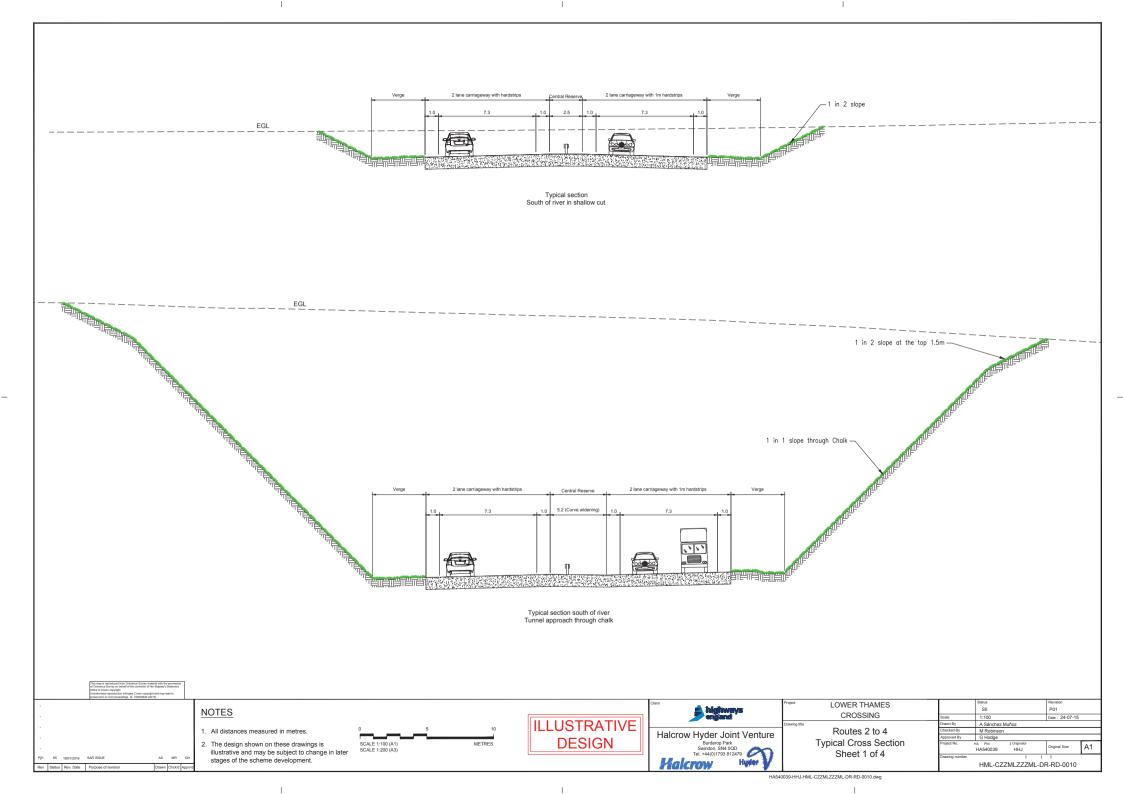
Appendix 3.6 Routes 2, 3 and 4 Typical Cross Sections

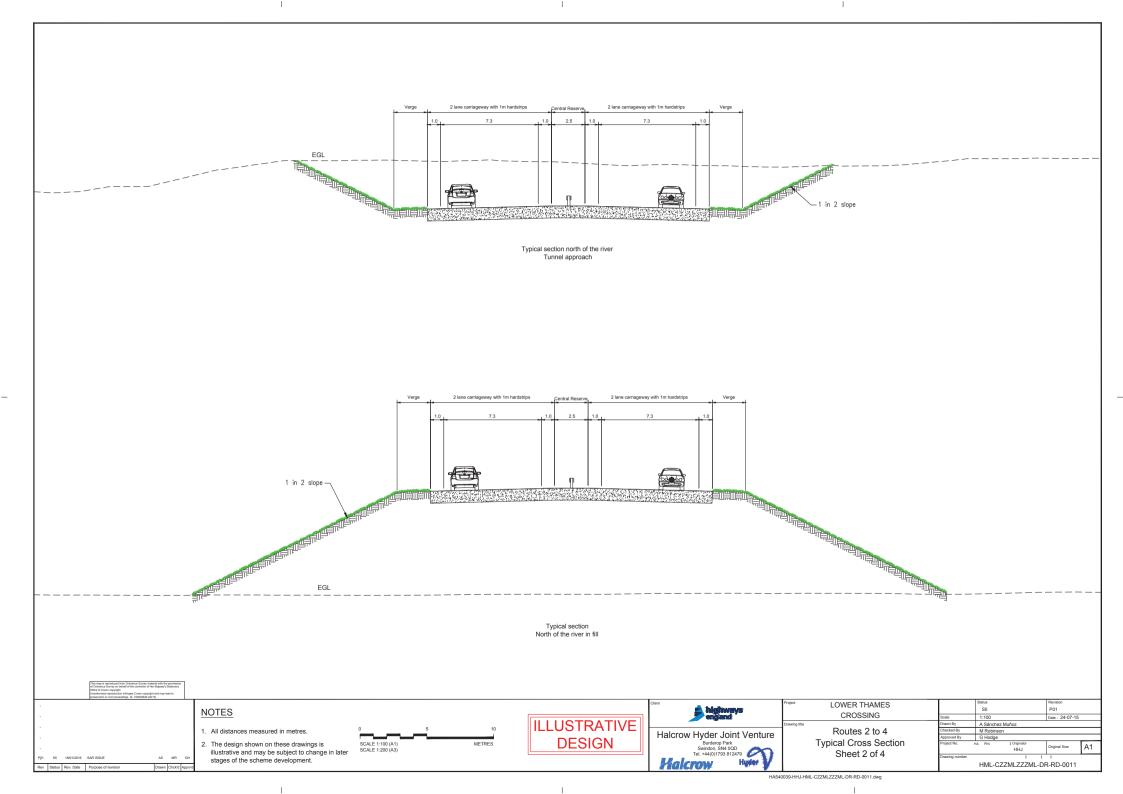
Routes 2 to 4 Typical Cross Section Sheet 1 of 4

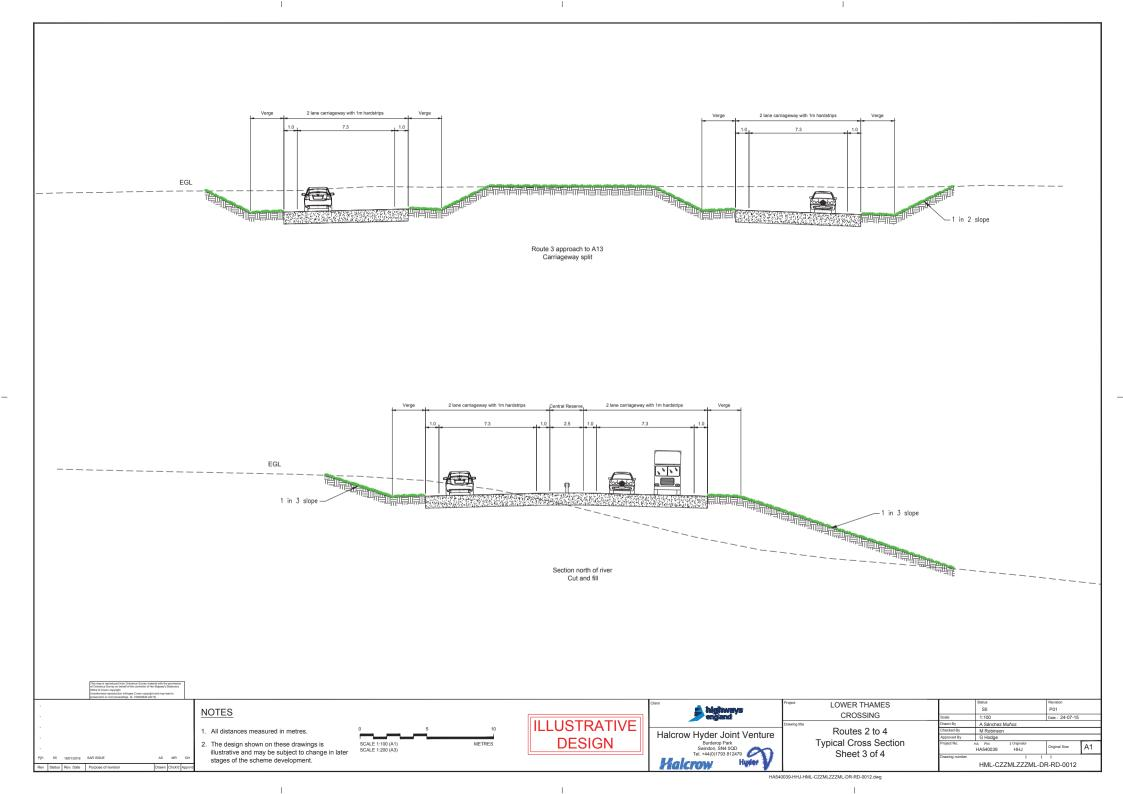
Routes 2 to 4 Typical Cross Section Sheet 2 of 4

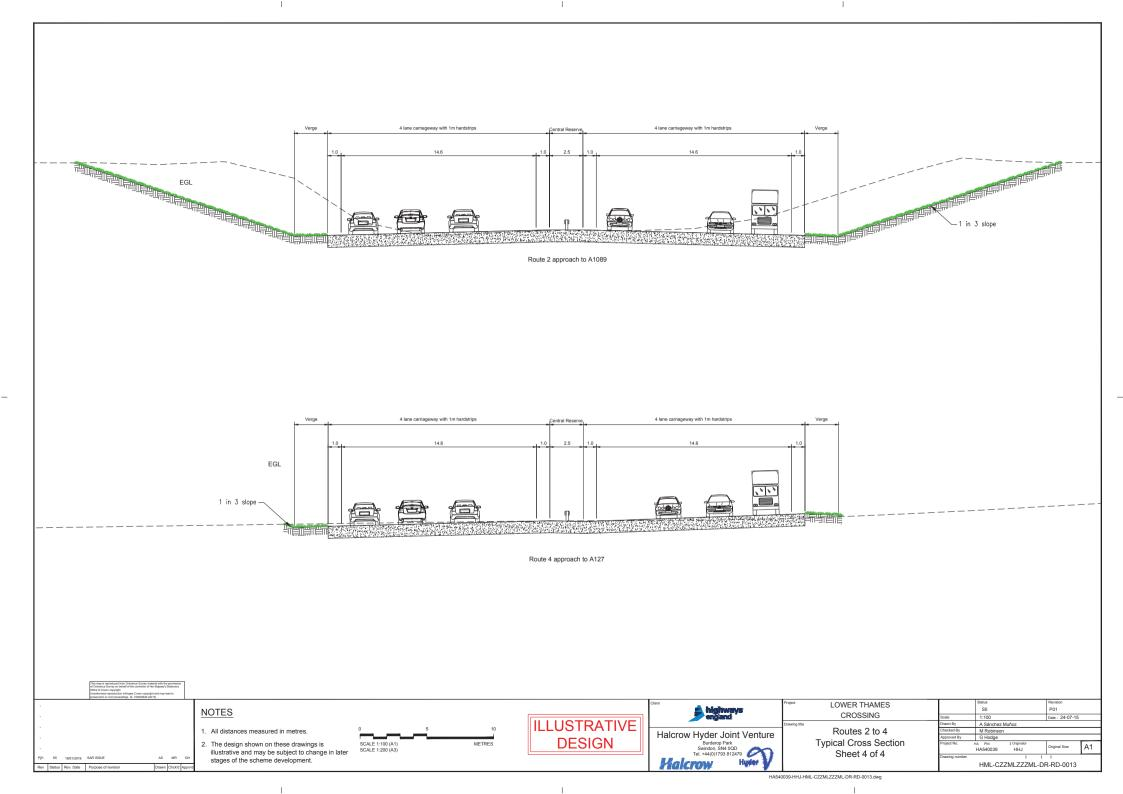
Routes 2 to 4 Typical Cross Section Sheet 3 of 4

Routes 2 to 4 Typical Cross Section Sheet 4 of 4



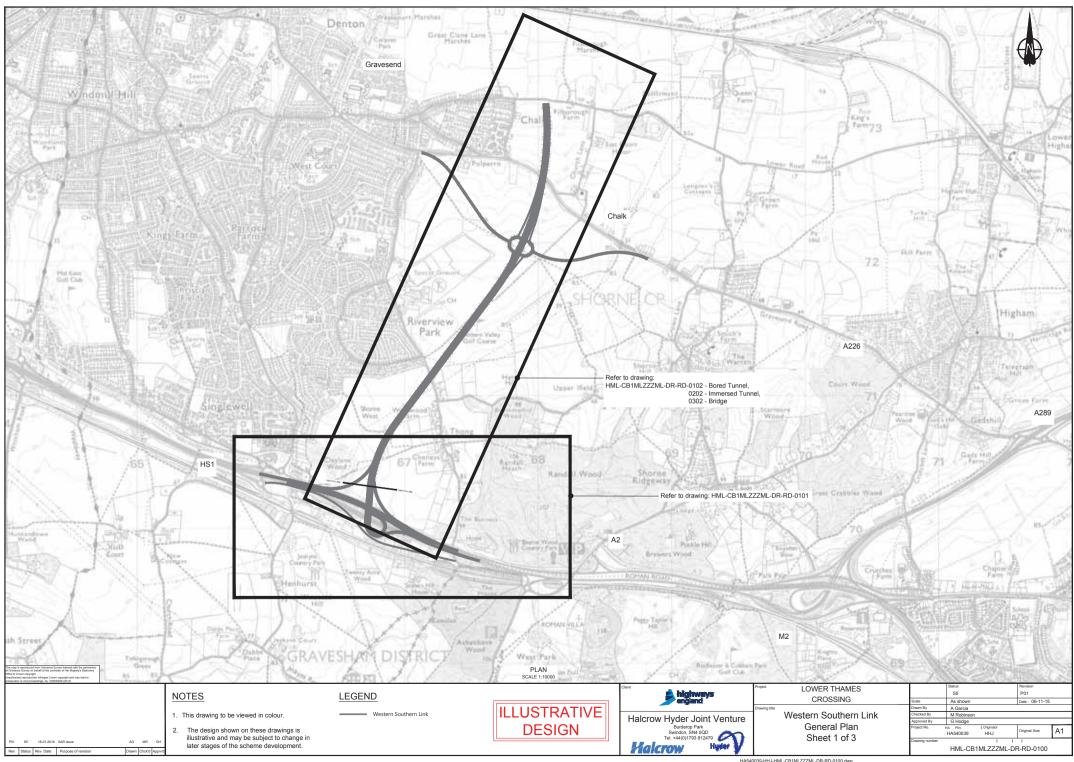






Appendix 3.7 WSL Plan and Profile Drawings

Western Southern Link General Plan Sheet 1 of 3 Western Southern Link Plan and Profile Sheet 2 of 3 Western Southern Link Bored Tunnel Plan and Profile Sheet 3 of 3 Western Southern Link Immersed Tunnel Plan and Profile Sheet 3 of 3 Western Southern Link Bridge Plan and Profile Sheet 3 of 3

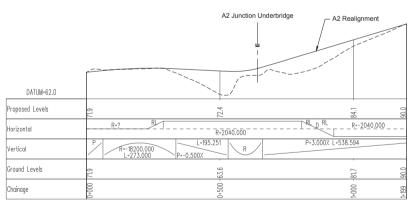


HA540039-HHJ-HML-CB1MLZZZML-DR-RD-0100.dwg

Cheneys Claylane, Randall Farm Wood Heath. Rand CH 0+000 The Burnett LEGEND - PLAN eskyns -Country Park NMU existing NMU stopped up wenty Acre NMU diversion Wood Henhurst ── Structure Scalers Hill The PLAN SCALE 1:5000 Mount Local road diversion LEGEND - PROFILE

---- Existing ground profile

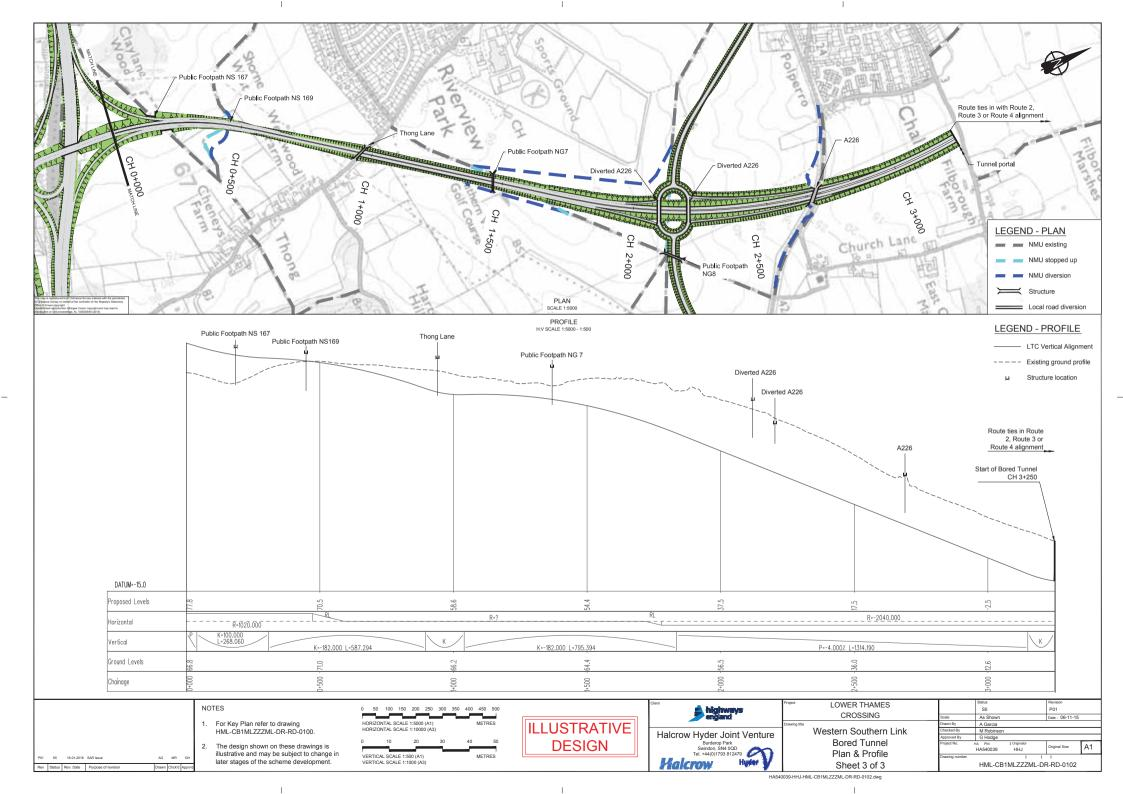
Structure location

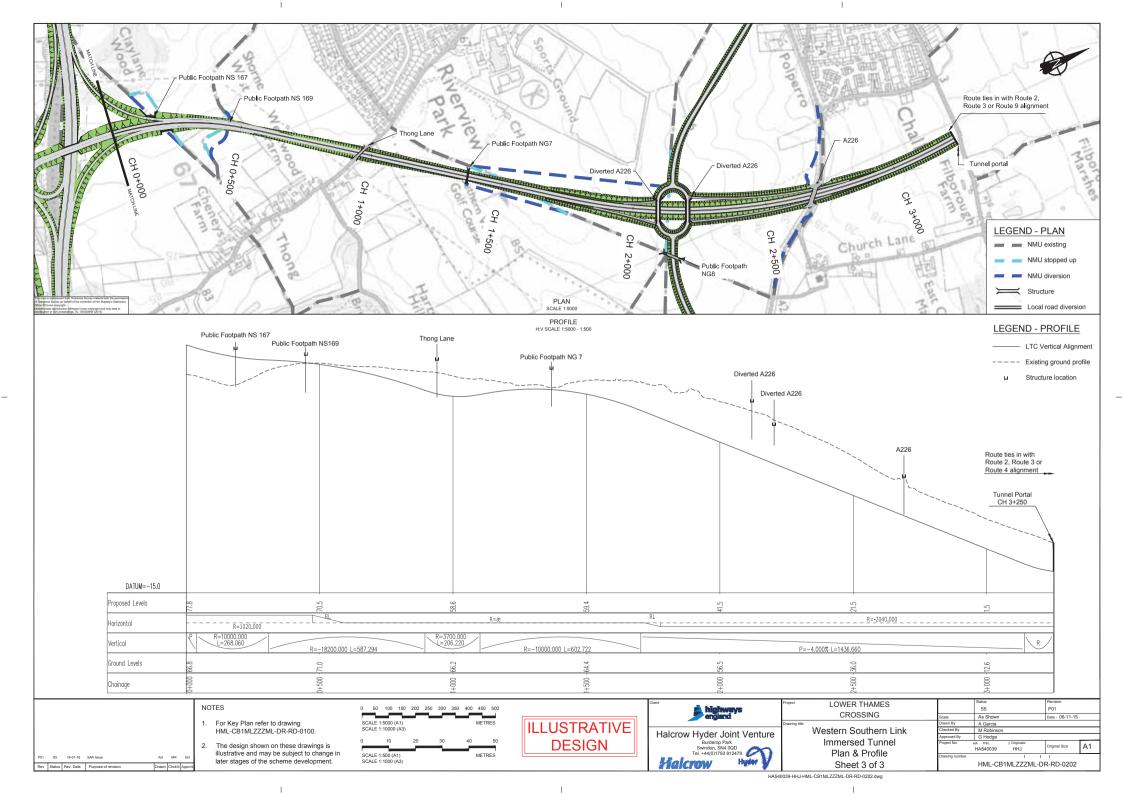


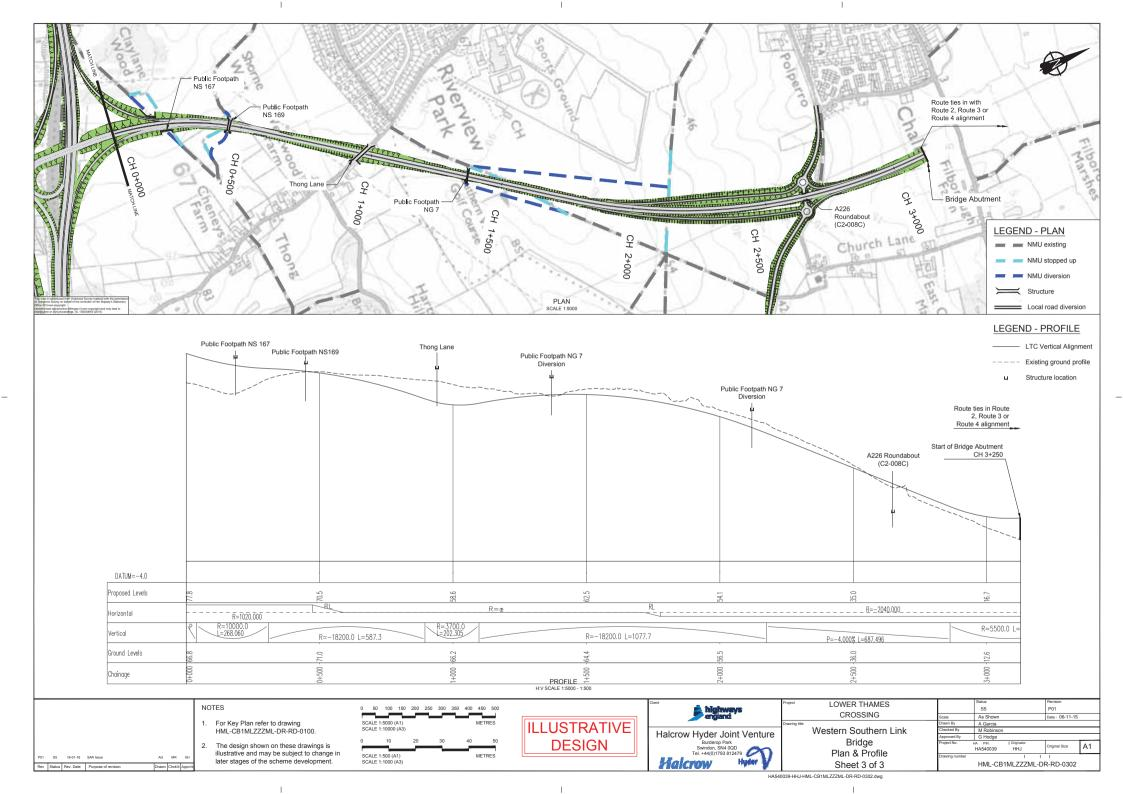
A2 REALIGNMENT PROFILE H:V SCALE 1:5000 - 1:500

LOWER THAMES NOTES S5 CROSSING METRES For key plan refer to drawing
 HML-CB1MLZZZML-DR-RD-0100. HORIZONTAL SCALE 1:5000 (A1) HORIZONTAL SCALE 1:10000 (A3) **ILLUSTRATIVE** A Garcia Western Southern Link Halcrow Hyder Joint Venture M Robinson Plan & Profile **DESIGN** Burderop Park Swindon, SN4 0QD Tel. +44(0)1793 812479 The design shown on these drawings is A1 Sheet 2 of 3 illustrative and may be subject to change in VERTICAL SCALE 1:500 (A1) VERTICAL SCALE 1:1000 (A3) METRES later stages of the scheme development. Halcrow HML-CB1MLZZZML-DR-RD-0101

HA540039-HHJ-HML-CB1MLZZZML-DR-RD-0101.dwg

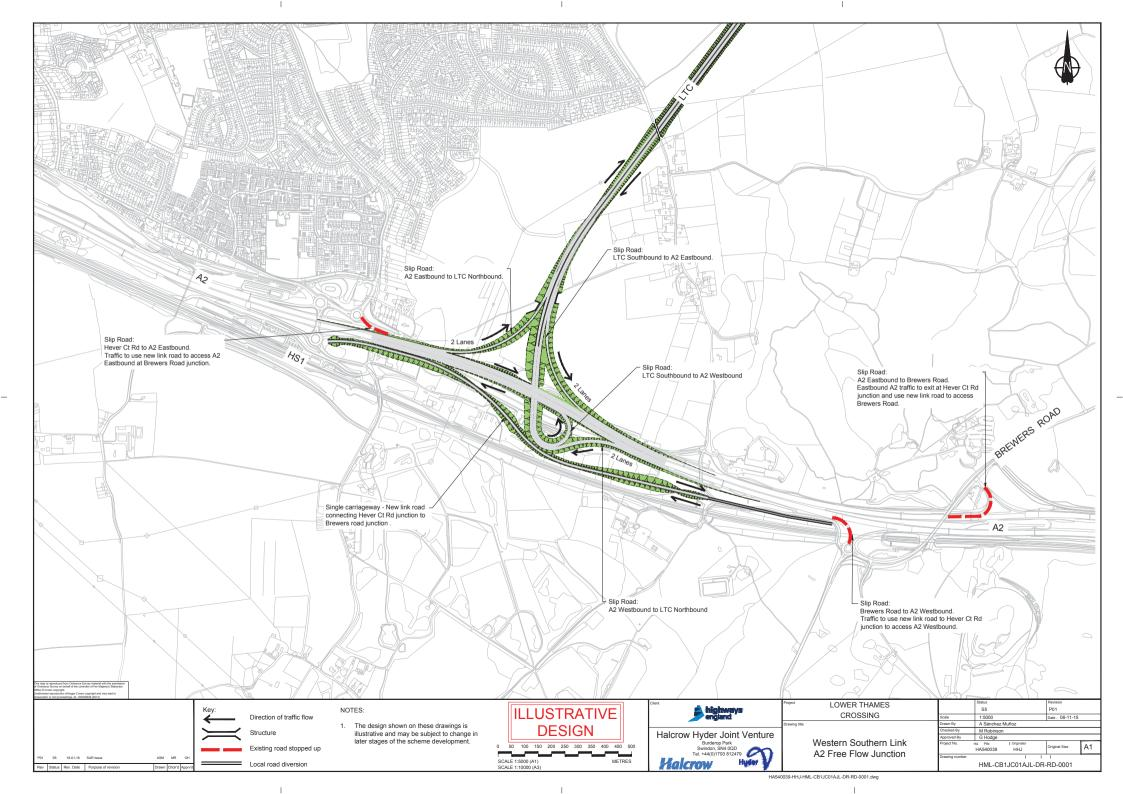






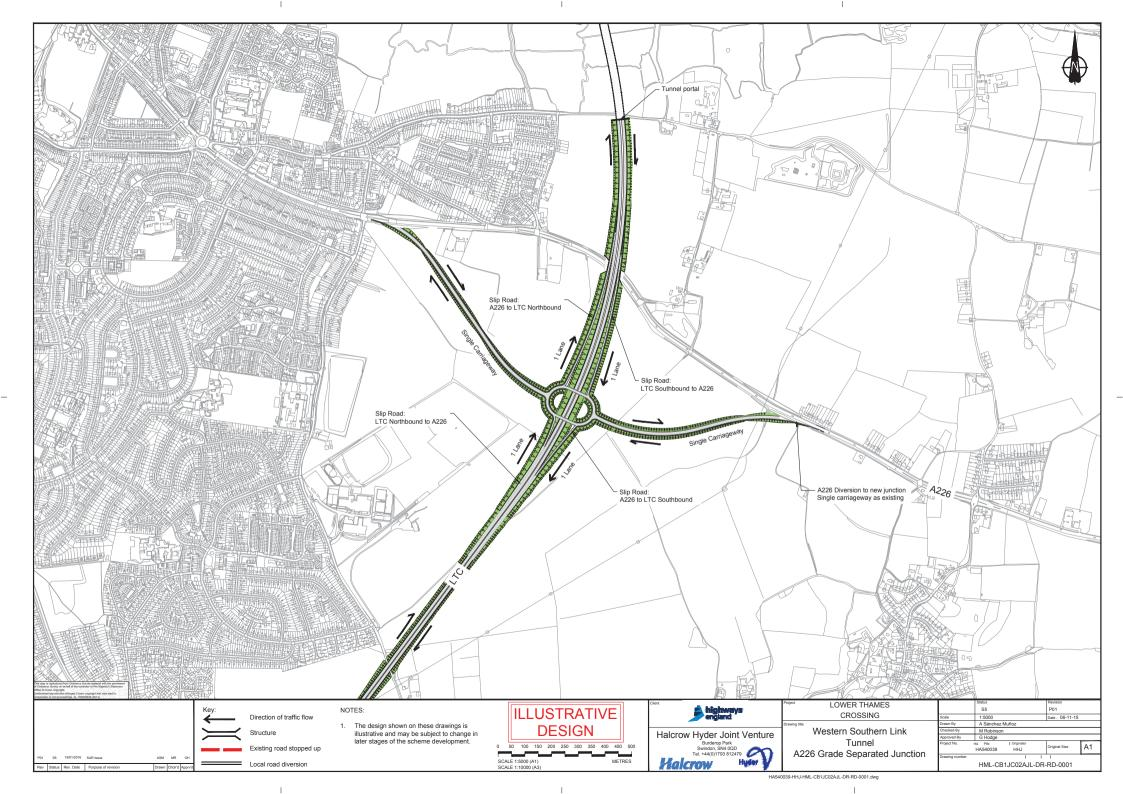
Appendix 3.8 WSL A2 Junction Drawing

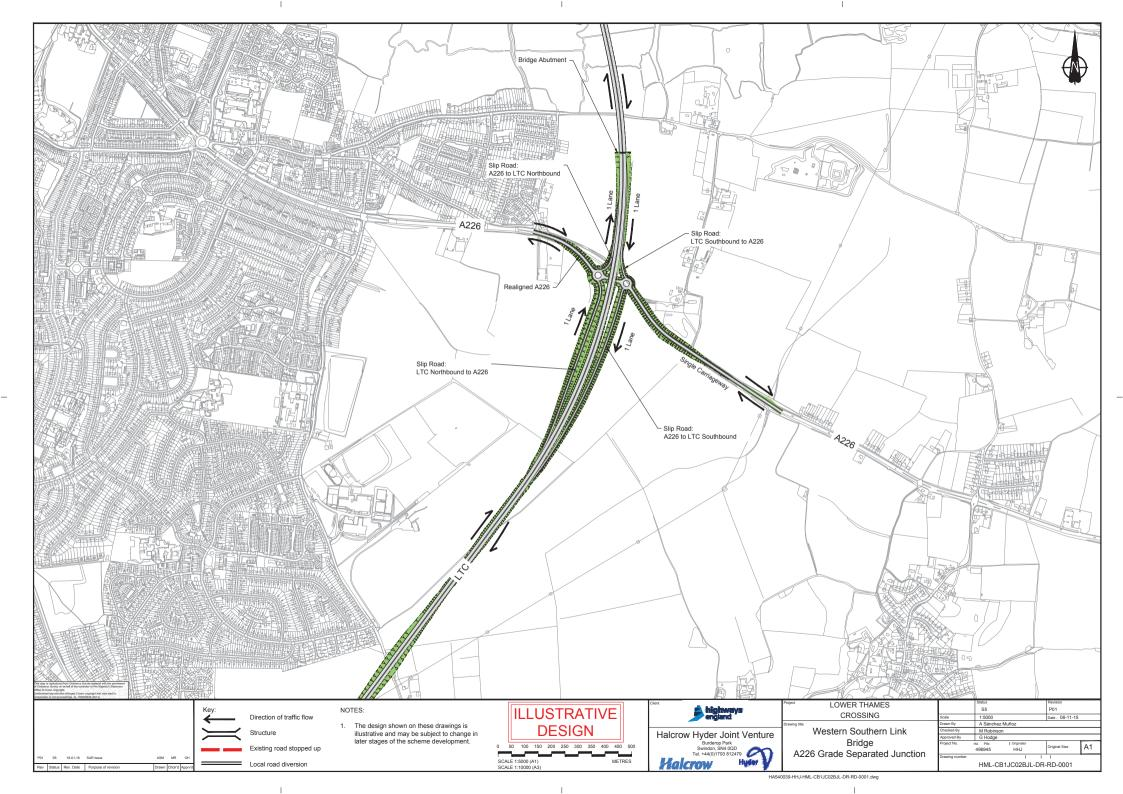
Western Southern Link A2 Free Flow Junction



Appendix 3.9 WSL A226 Junction Drawings

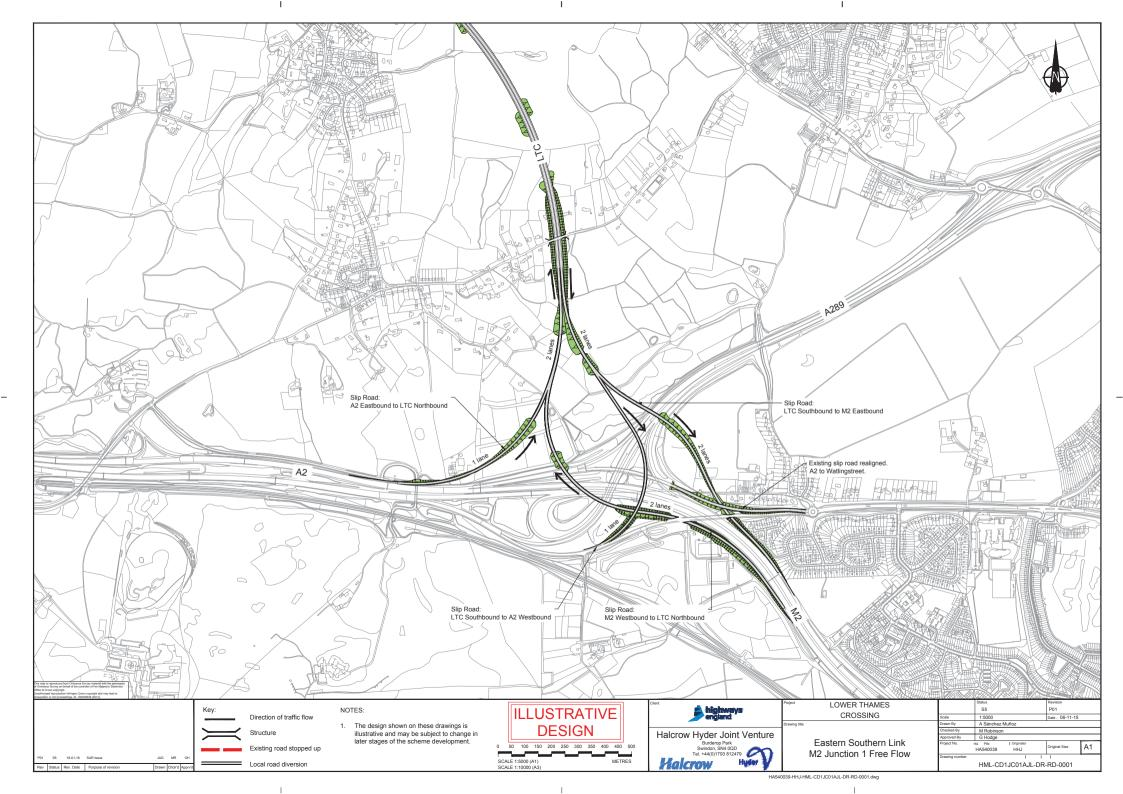
Western Southern Link Tunnel A226 Grade Separated Junction Western Southern Link Bridge A226 Grade Separated Junction





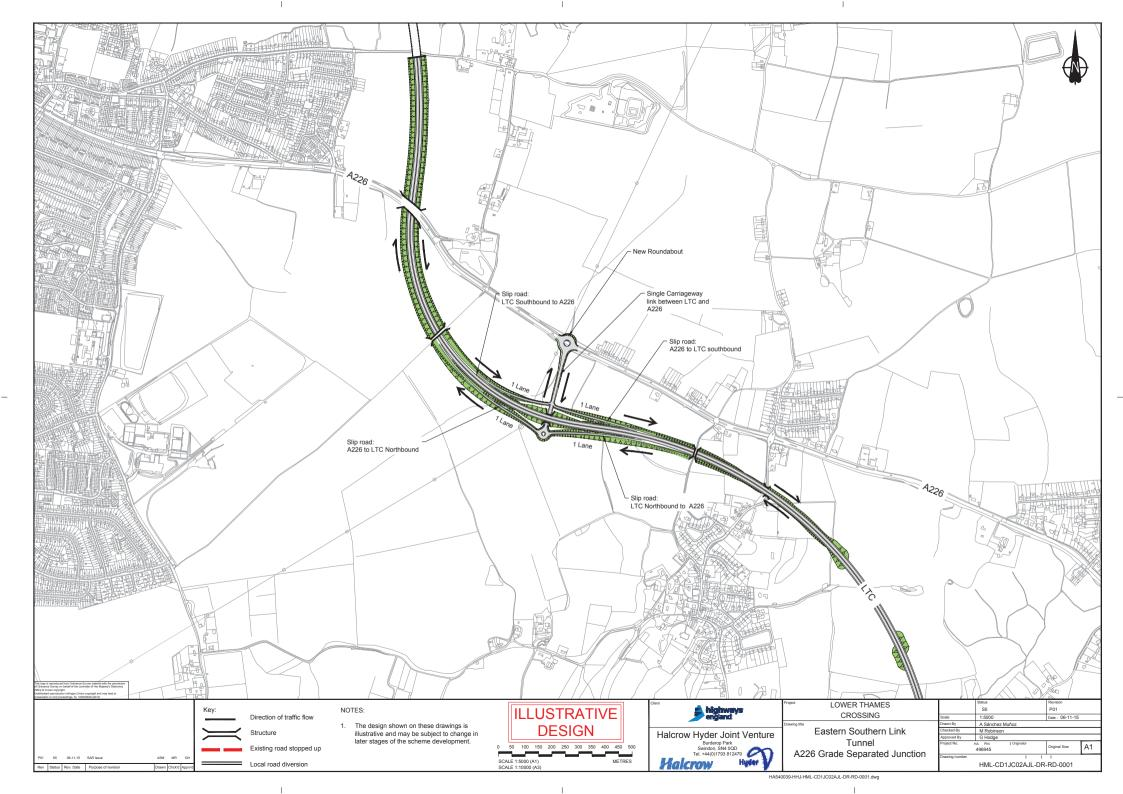
Appendix 3.10 ESL M2 Junction 1 Drawing

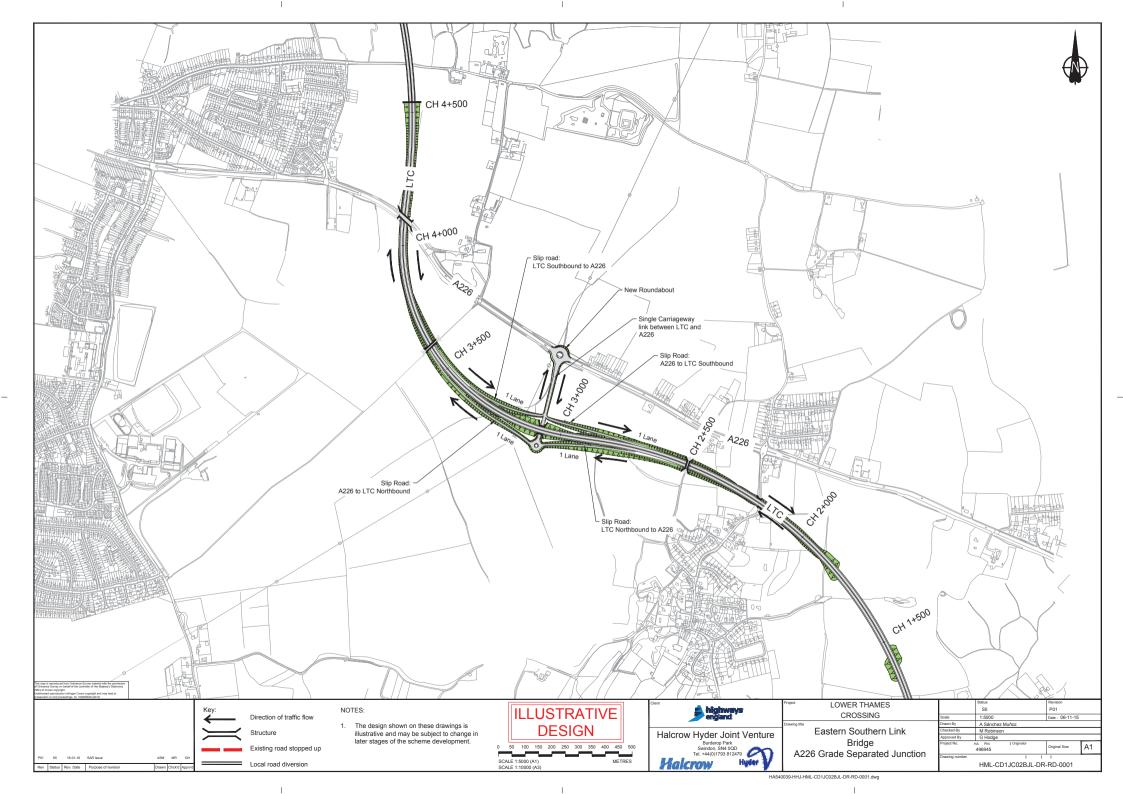
Eastern Southern Link M2 Junction 1 Free Flow



Appendix 3.11 ESL A226 Junction Drawings

Eastern Southern Link Tunnel A226 Grade Separated Junction Eastern Southern Link Bridge A226 Grade Separated Junction





If you need help accessing this or any other Highways England information, please call **0300 123 5000** and we will help you.



© Crown copyright 2016.

You may re-use this information (not including logos) free of charge in any format or medium, under the terms of the Open Government Licence. To view this licence: visit www.nationalarchives.gov.uk/doc/open-government-licence/ write to the Information Policy Team, The National Archives, Kew, London TW9 4DU, or email psi@nationalarchives.gsi.gov.uk.

This document is also available on our website at www.gov.uk/highways

If you have any enquiries about this publication email info@highwaysengland.co.uk or call 0300 123 5000*. Please quote the Highways England publications code PR133/15

Highways England creative job number s150687

Report No HA540039-HHJ-ZZZ-REP-ZZZ-010

*Calls to 03 numbers cost no more than a national rate call to an 01 or 02 number and must count towards any inclusive minutes in the same way as 01 and 02 calls.

These rules apply to calls from any type of line including mobile, BT, other fixed line or payphone. Calls may be recorded or monitored.

Registered office Bridge House, 1 Walnut Tree Close, Guildford GU1 4LZ Highways England Company Limited registered in England and Wales number 09346363

The Pre-Consultation Scheme Assessment Report details the assessment of options leading up to consultation. A final Scheme Assessment Report will be published post consultation.