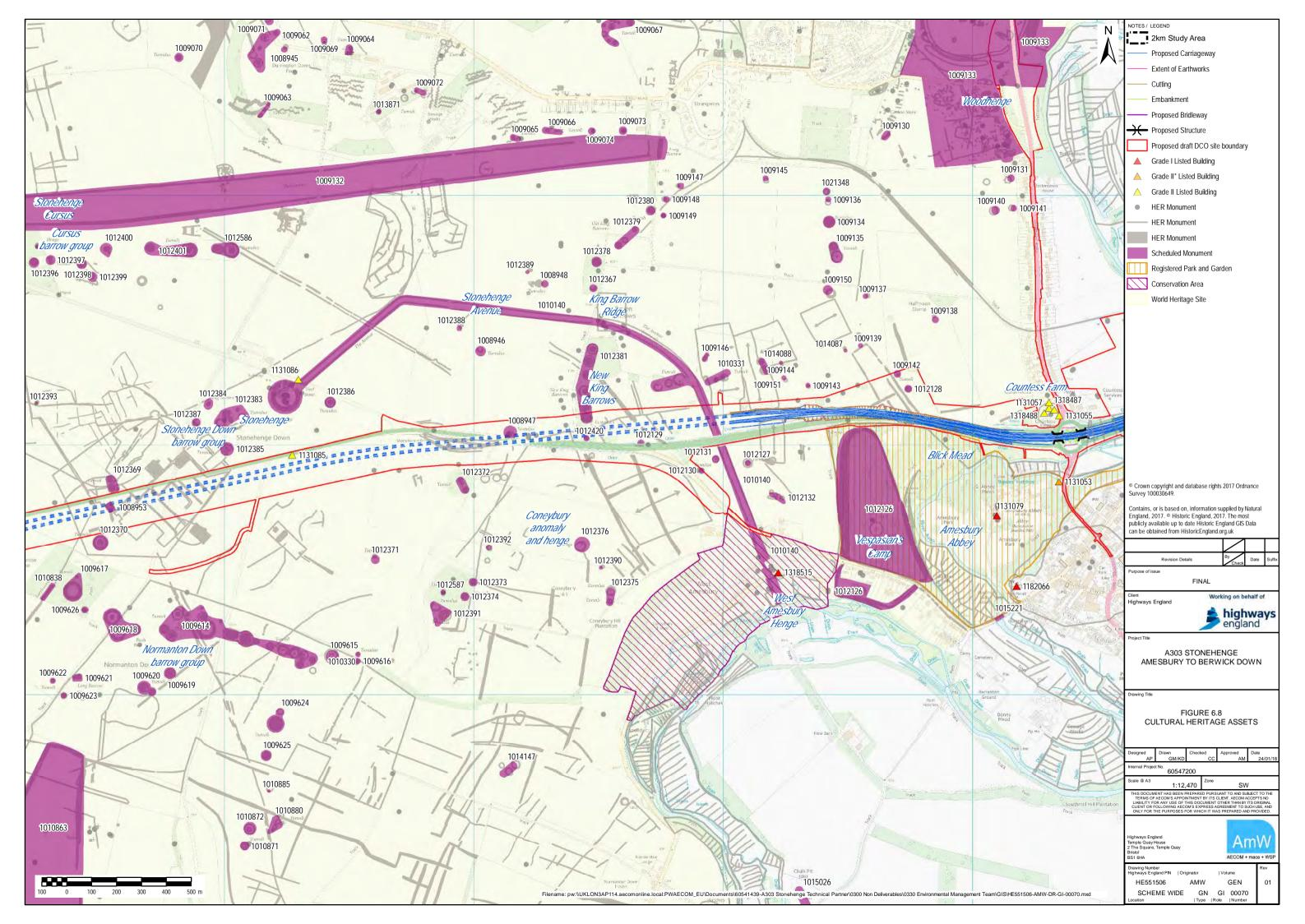
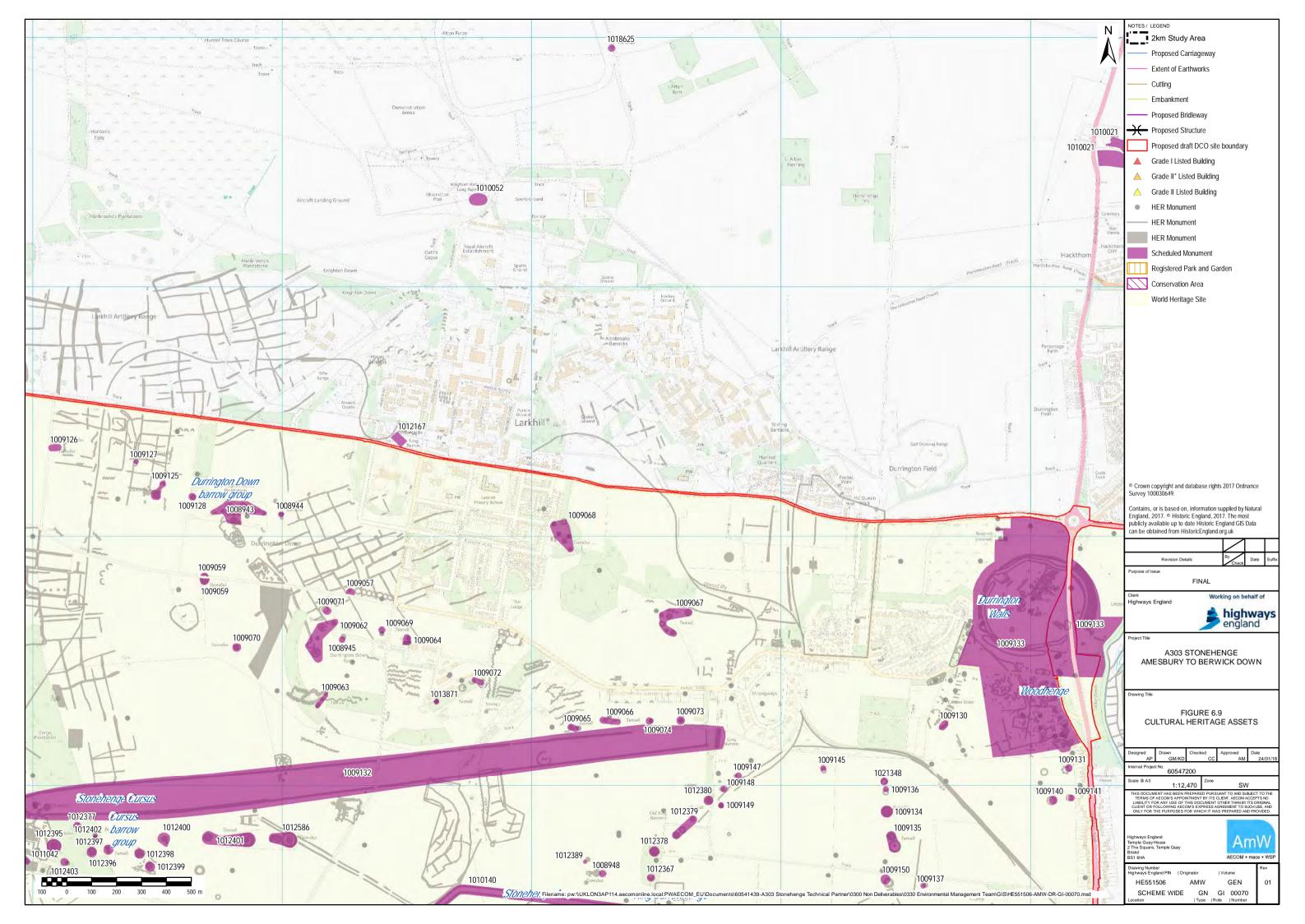
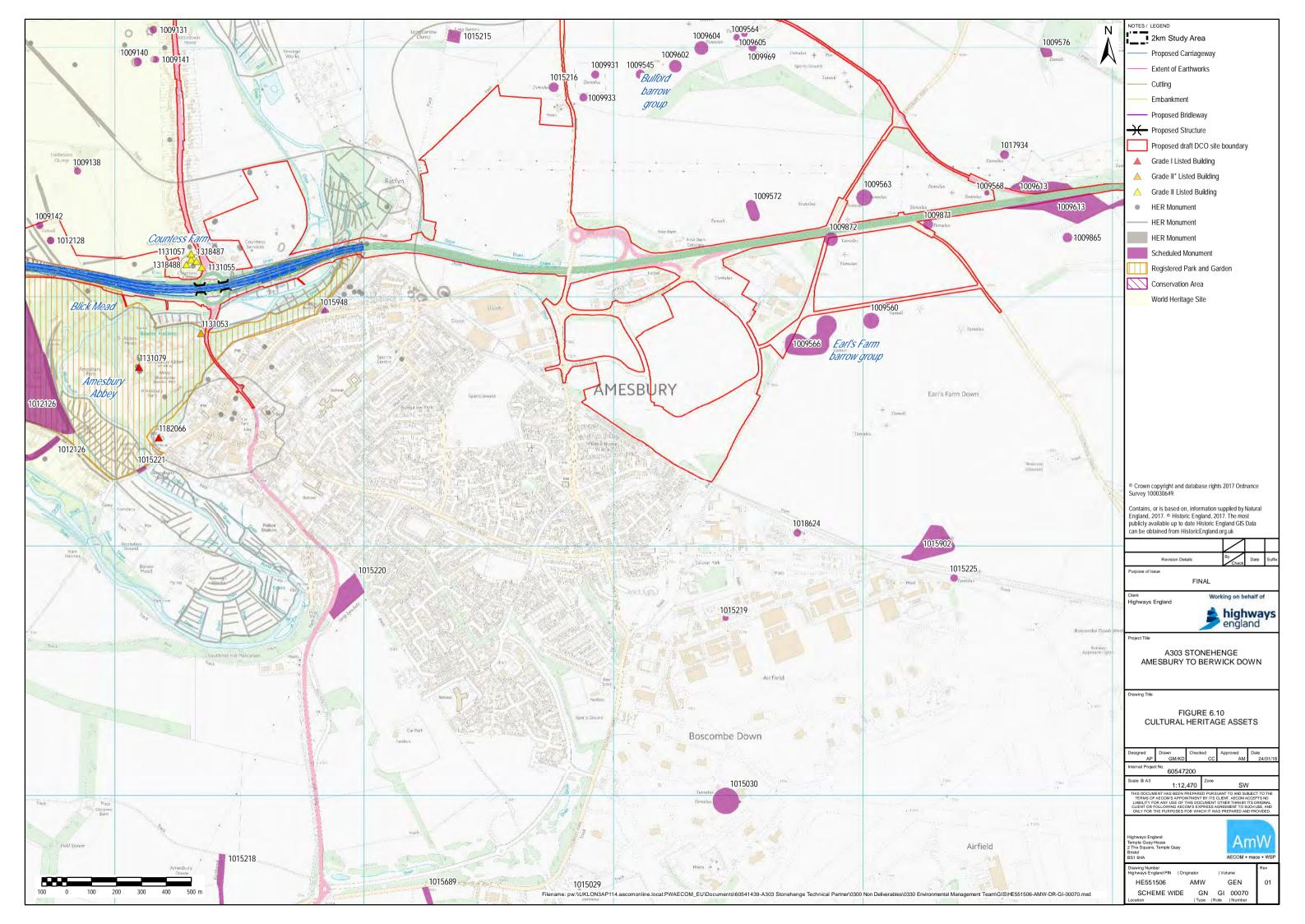
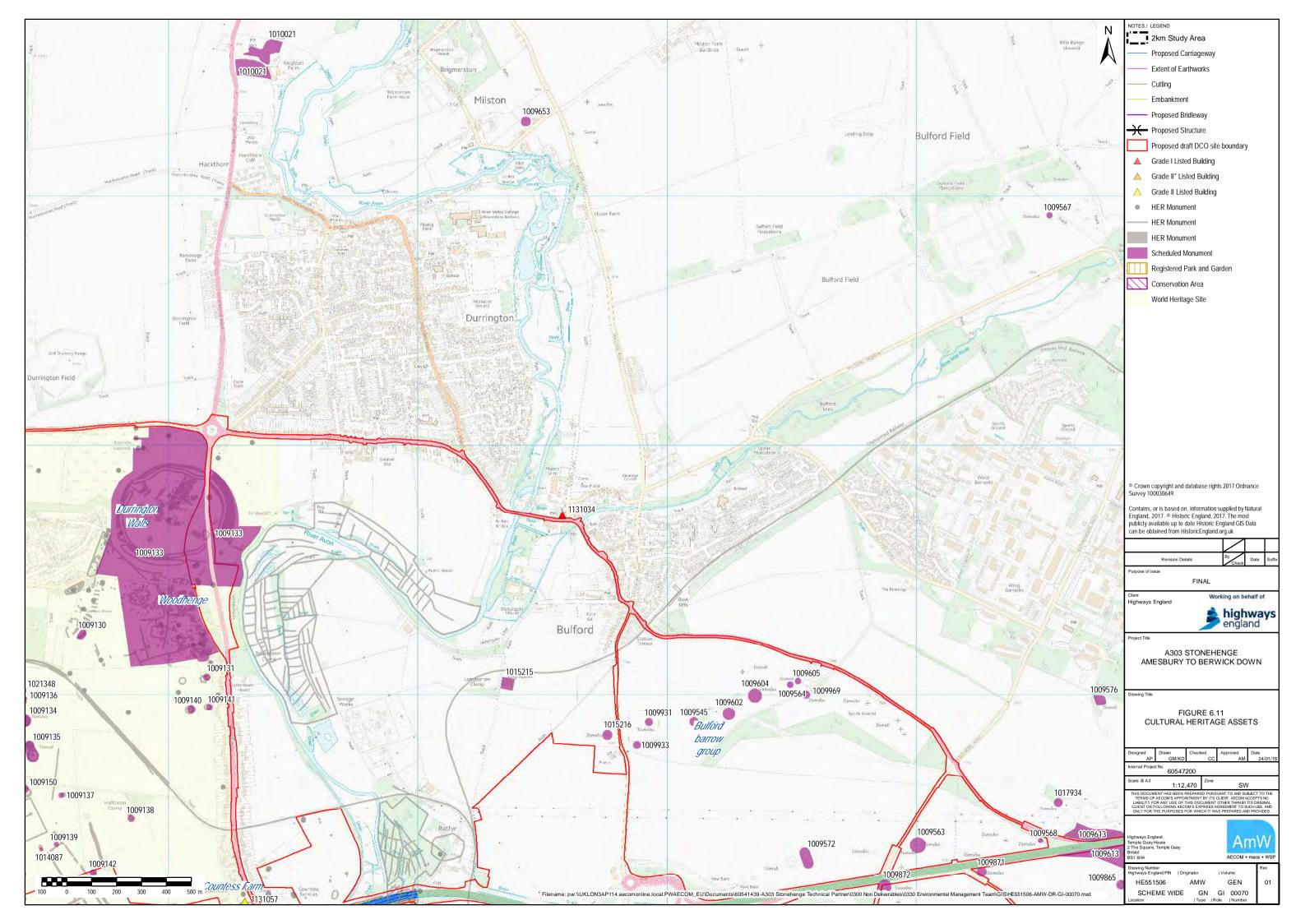


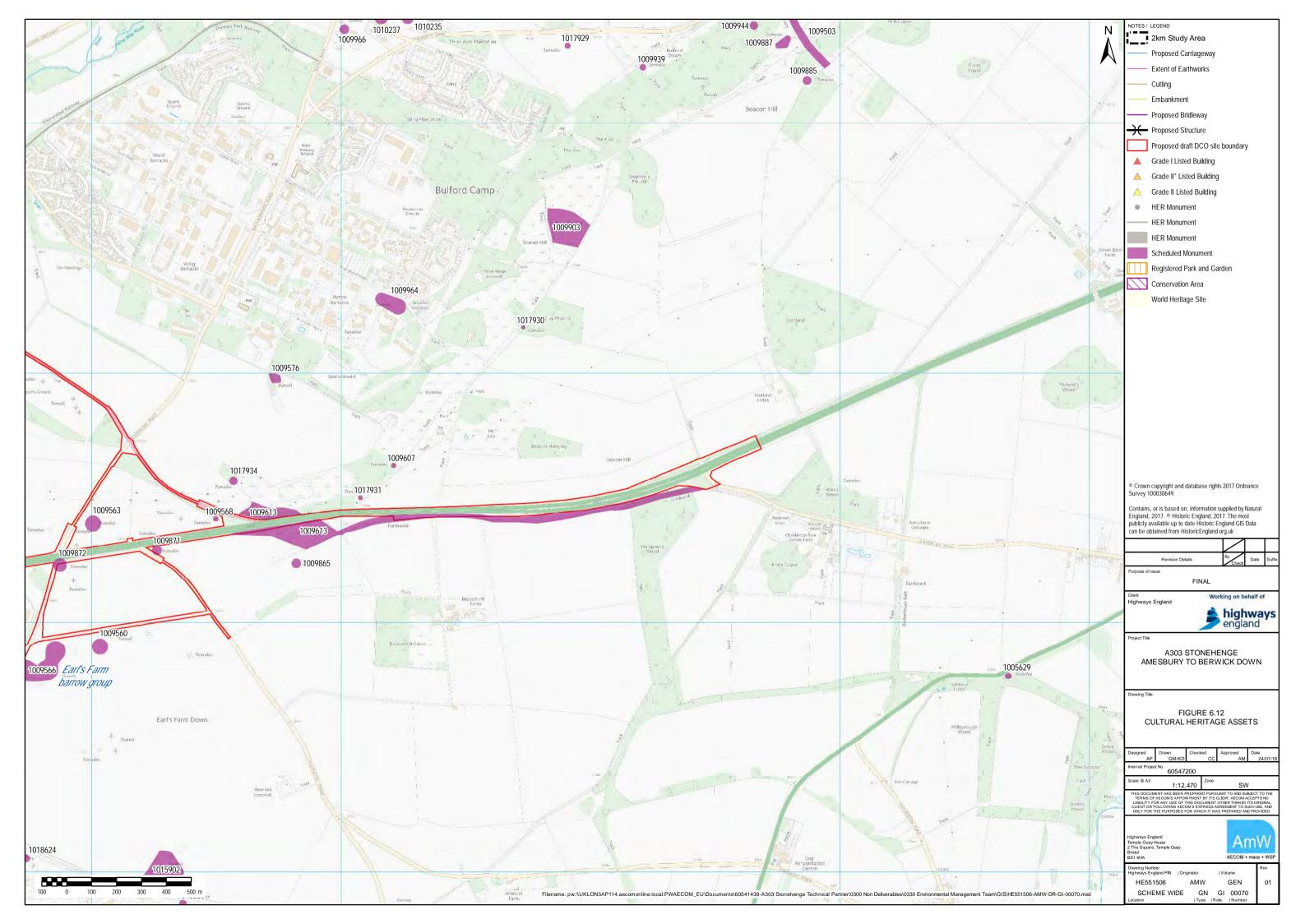
an San an ann an an Ann An	h .	NOTES /				
min and an and a construction of the second se		i!	2km Study Area			
009522			Proposed Carriageway			
Tunnilus and and and and are			Extent of Earthworks			
the state with the state of the state			Cutting			
	te.		Embankment			
and a star when and a star and a s	the .		Proposed Bridleway			
and and an and a street the		$\rightarrow$	Proposed Structure			
and any	12		Proposed draft DCO site	e boundar	v	
no sin stranger and and	il fan		Grade I Listed Building		5	
and an and and also also and an and a	-		0			
Alton Down			Grade II* Listed Building			
and the second sec	te:		Grade II Listed Building			
	ų	•	HER Monument			
an an an an an Track			HER Monument			
in in in. Tower			HER Monument			
et all all and a second s			Scheduled Monument			
			Registered Park and Ga	ırden		
an Antonio Anto		$\square$	Conservation Area			
$ \begin{array}{cccccccccccccccccccccccccccccccccccc$			World Heritage Site			
and and a star			· · · · · · · · · · · · · · · · · · ·			
the same the same the same						
an all all all and all						
and the set of the set						
we y						
- Inc.						
Alanbrookes	-					
Plantations	-					
	24					
FTITL						
LHHY	2					
ge			copyright and database right 00030649.	is 2017 Ord	nance	
		Contains	, or is based on, information	supplied by	Natural	
N.L	12	England,	2017. © Historic England, 20 vailable up to date Historic E	17. The mo	ost	
TTT	1		ptained from HistoricEngland		Data	
	1					
ITTIE V	1		Revision Details	By Check	Date	Suffix
	2	Purpose of				
-		Client	FINAL		-h-1*	
1- / 1		Highways	England Wo	rking on b		
274mm	1		2	high	wa	ys
R.	1	Deris -		engl	DIN	
1009125 Durrington Down	1	Project Title				
barrow group	1	AN	A303 STONEHE IESBURY TO BERV		OWN	
1009128 1008943	T					
100894	4					
	-	Drawing Tit	e			
Durringter	-100		FIGURE 6. ULTURAL HERITAC		сте	
1009059	-		ULI UKAL HEKITAG	JE A33	EIS	
1009059	1		· · · · ·		_	
Dadydeilar	1	Designed A	\$10.11 <b>2</b>	Approved AM	Date 1 24	/01/18
17		Internal Pro	60547200			
		Scale @ A3	1:12,470	S		
1009070	Y	TERMS	JMENT HAS BEEN PREPARED PURSU DF AECOM'S APPOINTMENT BY ITS C FOR ANY USE OF THIS DOCUMENT ( R FOLLOWING AECOM'S EXPRESS AC	LIENT AECOM	ACCEPTS	NO
Tumulas		CLIENT OI ONLY FOI	R FOLLOWING AECOM'S EXPRESS AG R THE PURPOSES FOR WHICH IT WA	SREEMENT TO	SUCH USE, ND PROVID	AND DED.
		Highways E Temple Qua	ngland y House re, Temple Quay	A	m٧	V
	-	2 The Squa Bristol BS1 6HA	o, compre veuldy		+ mace +	
		Drawing Nu Highways E	mber ngland PIN   Originator	Volume	R	BV
		HE58	51506 AMW	GEN		01
eam\GIS\HE551506-AMW-DR-GI-00070.mxd		SCH	EME WIDE GN	GI 0007		

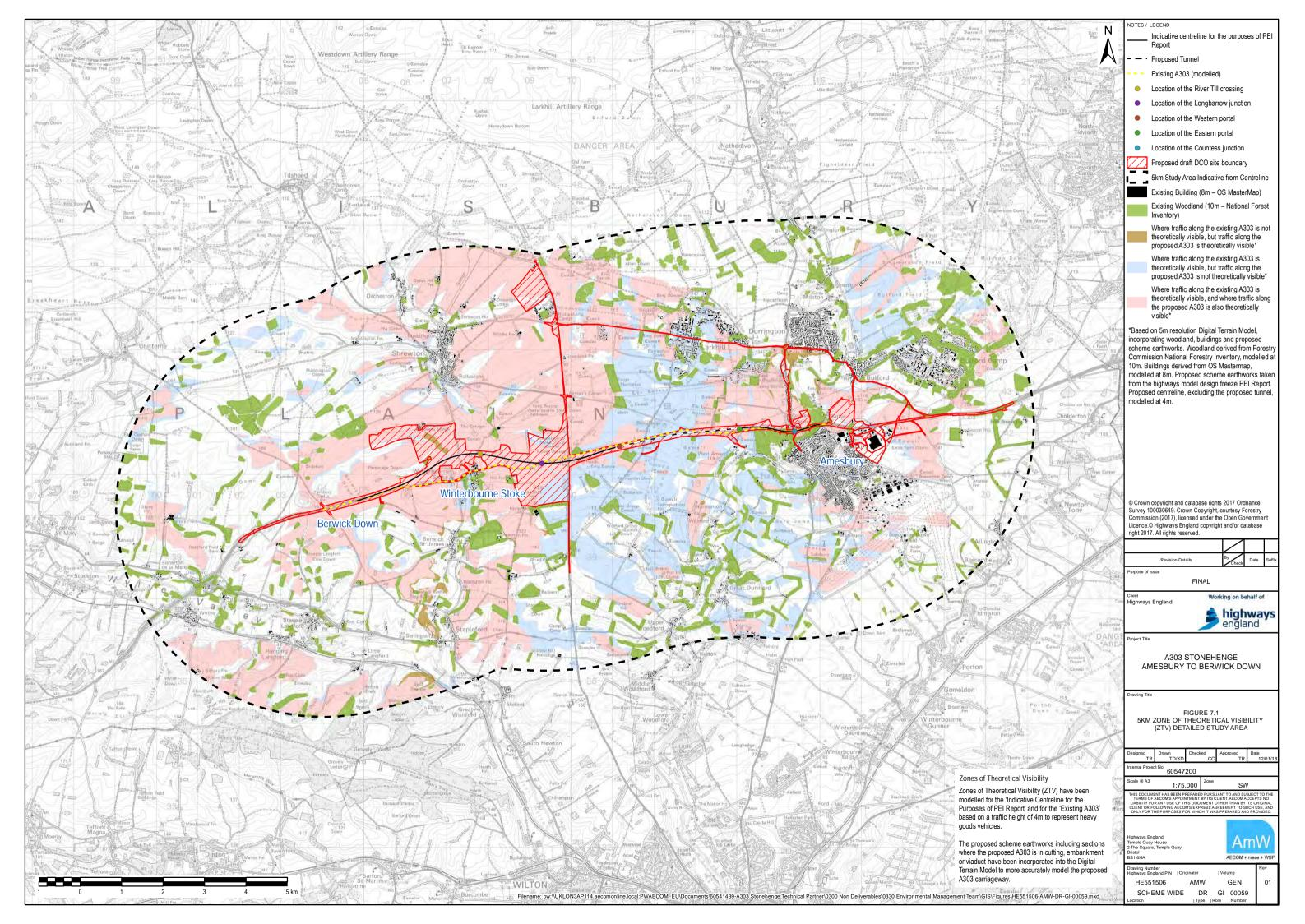


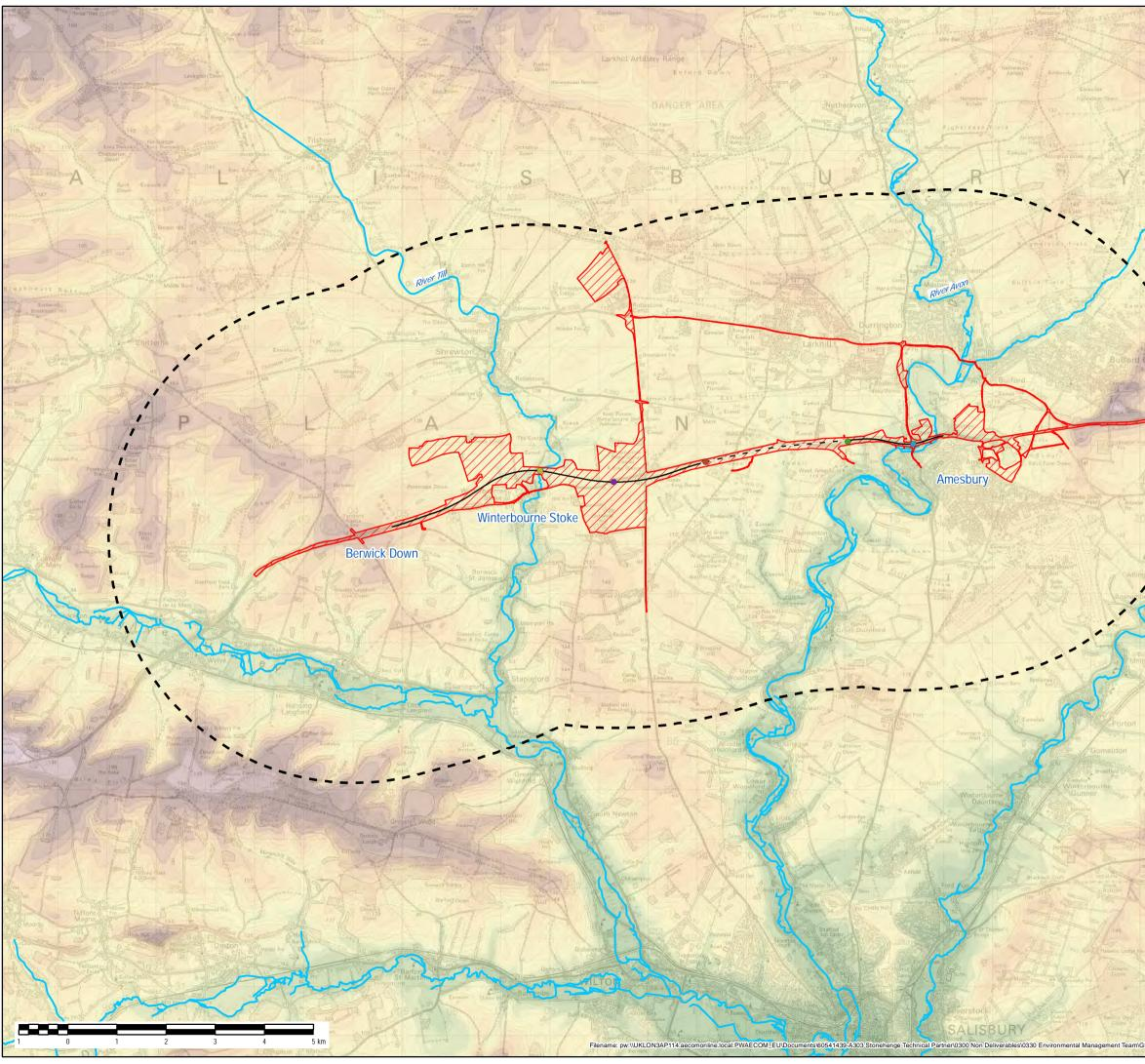




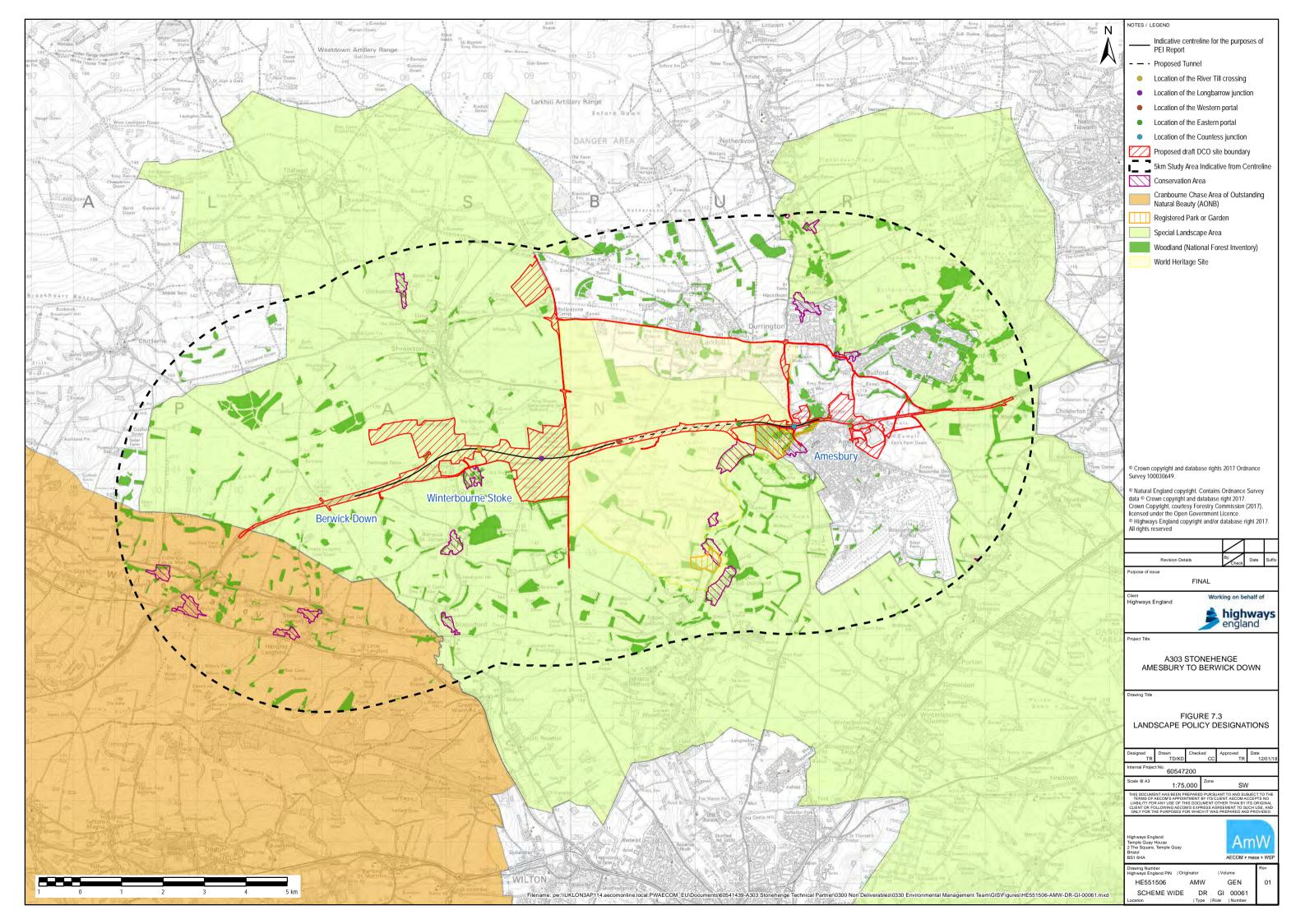


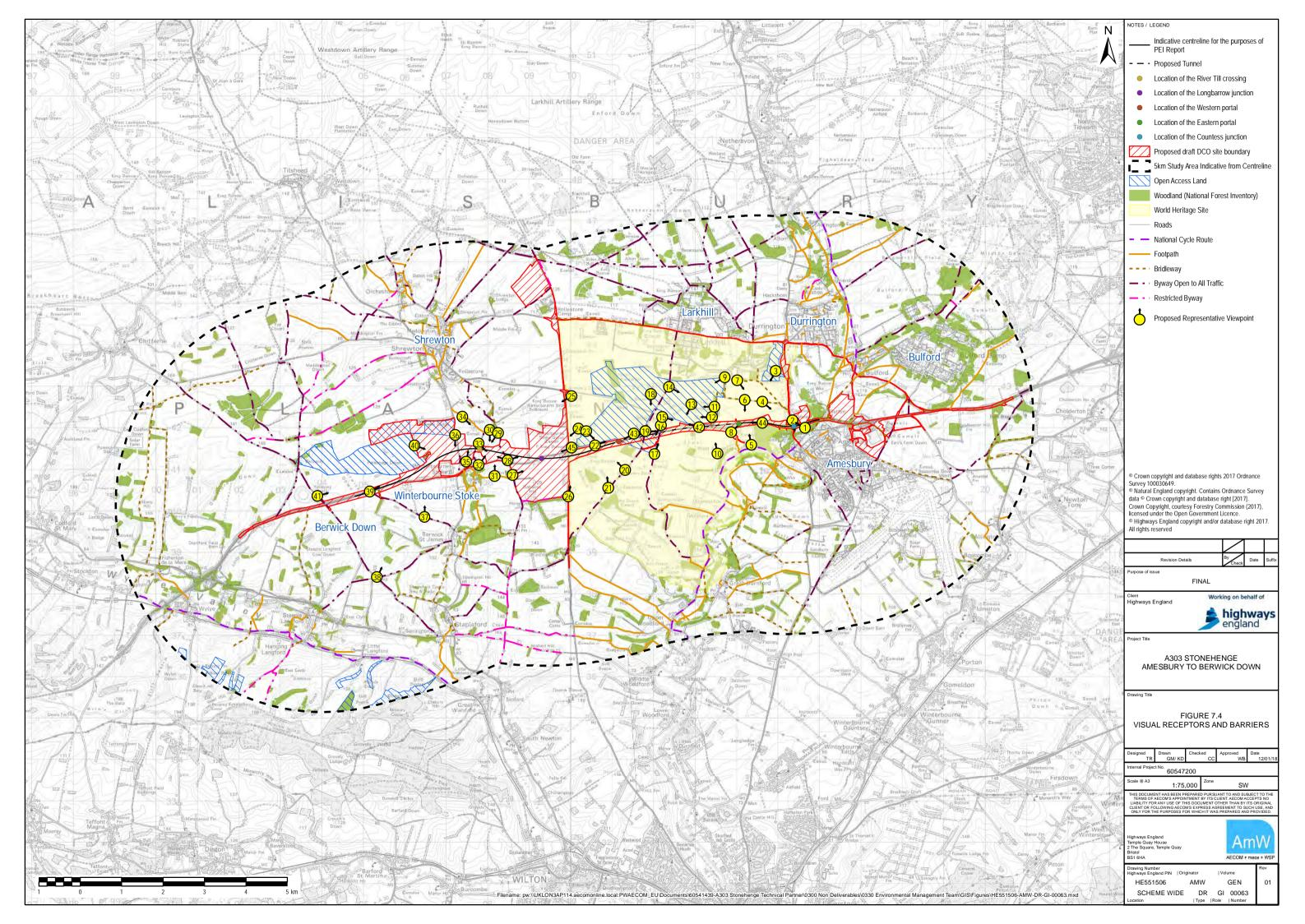


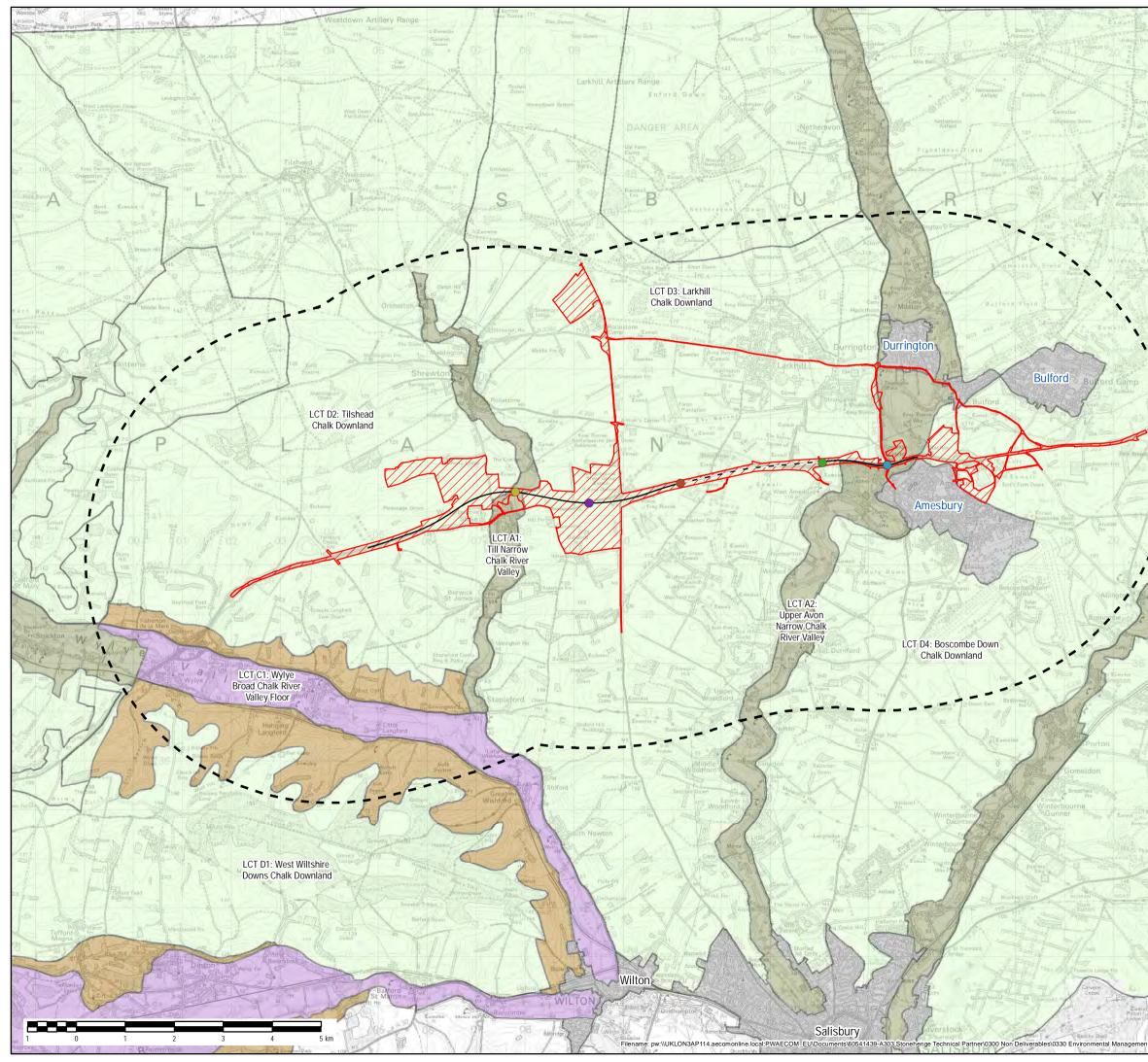




Histor Down	NOTES / LEGEND			
Supervision Supervision	Indicative centreline for the purposes of PEI Report			
	- — - Proposed Tunnel			
The law 105 maker of the law	River Network			
Complete North	<ul> <li>Location of the River Till crossing</li> </ul>			
Tidworth 2010	<ul> <li>Location of the Longbarrow junction</li> </ul>			
Alimanda and the second field of the second	Location of the Western portal			
There and the same to towerthe the	Location of the Eastern portal			
	<ul> <li>Location of the Countess junction</li> </ul>			
	Proposed draft DCO site boundary			
trighersten Down , CH - CH	5km Study Area Indicative from Centrelir			
Nare Warren		ie		
Works of the Works of	Topography (m)			
2 Eanal . John Parrows	<=50 >140 - 150			
Lution D.d.w.m. Collabor The Cross Bed	>50 - 60 >150 - 160			
	>60 - 70 >160 - 170			
AND MARK	>70 - 80 >170 - 180			
a summer of the	>80 - 90 >180 - 190			
AND AND A	>90 - 100 >190 - 200			
	>100 - 110 >200 - 210			
Tann as	>110 - 120 >210 - 220			
Samp	>120 - 130 >220			
	>130 - 140			
0 0				
Chinderton Ho 25				
hare Breeds Fin B				
112				
- A Laboration				
Cami Hat				
VIII				
PA # M Newton				
Tony				
I na Conv				
	© Crown copyright and database rights 2017 Ordnance Survey 100030649.			
	Survey 100030649.			
a conversion of the second sec	Survey 100030649. © Natural England copyright. Contains Ordnance Survey data © Crown copyright and database right 2017.	7.		
	Survey 100030649. © Natural England copyright. Contains Ordnance Survey	7.		
	Survey 100030649. © Natural England copyright. Contains Ordnance Survey data © Crown copyright and database right 2017. © Highways England copyright and/or database right 2017. All rights reserved			
esta ton	Survey 100030649. © Natural England copyright. Contains Ordnance Survey data © Crown copyright and database right 2017. © Highways England copyright and/or database right 2017. All rights reserved	7. Suffix		
	Survey 100030649.  © Natural England copyright. Contains Ordnance Survey data © Crown copyright and database right 2017.  © Highways England copyright and/or database right 2017. All rights reserved  Revision Details By Chack Date			
	Survey 100030649.   Natural England copyright. Contains Ordnance Survey data © Crown copyright and database right 2017.  Highways England copyright and/or database right 2017.  Highways England copyright and/or database right 2017.  Revision Details  Purpose of issue  FINAL  Client  Working on behalf of			
	Survey 100030649.    Natural England copyright. Contains Ordnance Survey data © Crown copyright and database right 2017.  Highways England copyright and/or database right 2017.  Revision Details  Purpose of issue  FINAL  Client  Highways England  Working on behalf of	Suffix		
	Survey 100030649.   Natural England copyright. Contains Ordnance Survey data © Crown copyright and database right 2017.  Highways England copyright and/or database right 2017.  Highways England copyright and/or database right 2017.  Revision Details  Purpose of issue  FINAL  Client  Working on behalf of	Suffix		
	Survey 100030649.    Natural England copyright. Contains Ordnance Survey data © Crown copyright and database right 2017.  Highways England copyright and/or database right 2017.  Revision Details  Purpose of issue  FINAL  Client  Highways England  Working on behalf of	Suffix		
and boot of the second se	Survey 100030649.   Natural England copyright. Contains Ordnance Survey data © Crown copyright and database right 2017.  Highways England copyright and/or database right 2017.  Revision Details  Purpose of issue  FINAL  Client Highways England  Project Title  A303 STONEHENGE	Suffix		
	Survey 100030649.   Natural England copyright. Contains Ordnance Survey data © Crown copyright and database right 2017.  Highways England copyright and/or database right 2017.  Revision Details  Purpose of issue  FINAL  Client  Highways England  Project Title  Project Title  Purpose of the	Suffix		
num num num num num num num num	Survey 100030649.   Natural England copyright. Contains Ordnance Survey data © Crown copyright and database right 2017.  Highways England copyright and/or database right 2017.  Revision Details  Purpose of issue  FINAL  Client Highways England  Project Title  A303 STONEHENGE	Suffix		
num hon	Survey 100030649.   Natural England copyright. Contains Ordnance Survey data © Crown copyright and database right 2017.  Highways England copyright and/or database right 2017.  Revision Details  Purpose of issue  FINAL  Client Highways England  Project Title  A303 STONEHENGE	Suffix		
num num num num num num num num	Survey 100030649.   Natural England copyright. Contains Ordnance Survey data © Crown copyright and database right 2017.  Highways England copyright and/or database right 2017.  Revision Details  Purpose of issue  FINAL  Client Highways England  Froject Title  A303 STONEHENGE AME SBURY TO BERWICK DOWN  Drawing Title	Suffix		
num num num num num num num num	Survey 100030649.   Natural England copyright. Contains Ordnance Survey data © Crown copyright and database right 2017.  Highways England copyright and/or database right 2017.  Revision Details  Purpose of issue  FINAL  Ctient Highways England  Project Trile  A3003 STONEHENGE  AMESBURY TO BERWICK DOWN	Suffix /S		
num num num num num num num num	Survey 100030649. Natural England copyright. Contains Ordnance Survey data © Crown copyright and database right 2017. Highways England copyright and/or database right 2017. Revision Details Purpose of Issue FINAL Client Highways England Project Title A303 STONEHENGE AME SBURY TO BERWICK DOWN Drawing Title FIGURE 7.2	Suffix /S		
and and and and and and and and and and	Survey 100030649.	Suffix /S		
and a book of the second secon	Survey 100030649.	Suffix /S		
and a second sec	Survey 100030649.   Natural England copyright Contains Ordnance Survey data © Crown copyright and database right 2017.  Highways England copyright and/or database right 2017.  Revision Details  Purpose of issue  FINAL  Client  Highways England  Project Title  A3003 STONEHENGE  AME SBURY TO BERWICK DOWN  Drawing Title  FIGURE 7.2  TOPOGRAPHY AND WATERCOURSES  Designed T  Drawn TD/KD  Checked C  Approved T  Date  Purpose No.  No.  No.  No.  No.  No.  No.  No.	Suffix /S		
and a second sec	Survey 100030649.	Suffix /S S		
and a second sec	Survey 100030649.   Natural England copyright Contains Ordnance Survey data © Crown copyright and database right 2017.  Highways England copyright and/or database right 2017.  Revision Details  Purpose of issue FINAL  Client Highways England  Project Title  A3003 STONEHENGE AME SBURY TO BERWICK DOWN  Drawing Title  FIGURE 7.2  TOPOGRAPHY AND WATERCOURSES  Designed TR Drawn TD/KD Checked CC Approved TR Drawn 60547200 Scale @ A3 1:75,000 Zone SW	Suffix /S S		
and a second sec	Survey 100030649.	Suffix /S S		
alle alle	Survey 100030649.   Natural England copyright Contains Ordnance Survey data © Crown copyright and database right 2017.  Highways England copyright and/or database right 2017.  Highways England copyright and/or database right 2017.  Revision Details  Pupose of issue  FINAL  Client  Highways England  Project Title  A303 STONEHENGE  AME SBURY TO BERWICK DOWN  Drawing Title  FIGURE 7.2  TOPOGRAPHY AND WATERCOURSES  Designed TR  Drawn TD/KD  Checked CC  Approved TR  Date  TXT DOCUMENT HAS DEED INFORMED TO THE SURGERS  Not Checked CC  Approved TR  Designed TR  Drawn TTIS  Checked CC  Approved TR  Date  TD/KD  Checked CC  Approved TR  Date  TD/KD  Checked CC  Approved TR  Date  TD/KD  Checked CC  Approved SURGERS  CLIENT FACTOR SURGERS  AND PROVIDE THE DURDRESS FOR WHICH TWAS PREPARED AND PROVIDE  Highways England  Highways England  Highways England  Highways England  Checked CD  Highways England  Highways England  Highways England  Checked CD  Highways England  Highways England  Highways England  Checked  Highways England  Highw	Suffix /S S		
alle alle	Survey 100030649.  Natural England copyright Contains Ordnance Survey data © Crown copyright and database right 2017.  Highways England copyright and/or database right 2017.  Revision Details Pupose of issue FINAL Client Highways England FINAL Client FINAL Client Highways England FINAL Client FINAL Client Highways England FINAL Client Highways England FINAL Client FINAL FINA	Suffix		
and a second sec	Survey 100030649.  Natural England copyright Contains Ordnance Survey data © Crown copyright and database right 2017.  Highways England copyright and/or database right 2017.  Revision Details  Pupose of issue FINAL  Client Highways England  Project Title  A3003 STONEHENGE AME SBURY TO BERWICK DOWN  Project Title  FIGURE 7.2 TOPOGRAPHY AND WATERCOURSES  Designed TR Drawn TD/XD Checked CC Approved TR Drawn Checked CC Approved TR Drawn Checked CC Approved CC Co Scale @ A3 1:75,000 Cone SW  Highways England  Highwa	Suffix		
and a second sec	Survey 100030649.   Natural England copyright Contains Ordnance Survey data © Crown copyright and database right 2017.  Highways England copyright and/or database right 2017.  Highways England  Pupose of issue  FINAL  Client Highways England  Project Title  A3003 STONEHENGE AME SBURY TO BERWICK DOWN  Drawing Title  FIGURE 7.2  TOPOGRAPHY AND WATERCOURSES  Designed TR Drawn TR Dravn Checked C  Approved TR Drawn TR Dravn Checked C  Approved Scale @ A3  1:75,000  Checked C  Highways England  St 61A  Proving Number Highways England  Reversion Approved C  Reversion C  Reversion Approved C  Reversion C  Reve	Suffix		







Côw Down	NOTES / LEGEND
Carry States	Indicative centreline for the purposes of PEI Report
Sidbury Hill	– – · Proposed Tunnel
	Location of the River Till crossing
Of Var Challen Trosseller	Location of the Longbarrow junction
155 North TC TERM	Location of the Western portal
Clarenton La Fill	Location of the Eastern portal
A standard Ru A standard	Location of the Countess junction
Tidvorth Camp	Proposed draft DCO site boundary
a South	5km Study Area Indicative from Centreline
CH. CH. Toword Ch.	District Landscape Character Type (derived
Comuli Hillie Waran Homorem Works 200	from the Salisbury District Landscape Character Assessment (2008)):
Tanan P ( Contractor	LCT A: Narrow Chalk River Valley
win Complex The Cross Belt	LCT B: Broad Chalk River Valley Slopes
and the second second	LCT C: Broad Chalk River Valley Floor
Shipto	LCT D: Chalk Downland
P 972 4	Townscape
Sanddingt	The entire study area is within National Character
Solar Solar	The entire study area is within National Character Area 132:Salisbury Plain and West Wiltshire Downs
Farm 93 Solar Farm	
1 A Hore	
Choldenon Choldenon	
Curry 102 Cumilias	
The Conser	
i de la	
1 JCK - P	© Crown copyright and database rights 2017 Ordnance
ony ony	Survey 100030649.
Kanner In A M	© Historic England 2016. Contains Ordnance Survey data © Crown copyright and database right 2016 The
	Historic England GIS Data contained in this material was obtained in 2016. The most publicly available up
	to date Historic England GIS Data can be obtained from HistoricEngland.org.uk.
	Revision Details By Check Date Suffix
Tower*	Purpose of issue FINAL
to be a man 1	
Boscomba Down	Highways England
La 103 Cumal	highways england
dmiston +	Project Title
1 - Contraction of the State	
95 136 Eliston + D	A303 STONEHENGE AMESBURY TO BERWICK DOWN
Porton Email 119	AWE ODOLT TO BERWICK DOWN
Dawn o Ramal Linak	Drawing Title
	FIGURE 7.5
123 Guttendye	PUBLISHED LANDSCAPE
Inv Down 102 1 131	CHARACTER STUDIES
Winterperine O Automation	Designed Drawn Checked Approved Date
Protection Protection	Designed TR         Drawn TD/KD         Checked CC         Approved TR         Date 12/01/18           Internal Project No.         T         12/01/18         T         12/01/18
Director Firsdown	TR         TD/KD         CC         TR         12/01/18           Internal Project No.         60547200         5
Tradewn Brisdown Source and the Manor Monorcha Wey Dimstate Print Wey Dimstate Print Wey Dimstate Print Wey Dimstate Print Wey Dimstate Print Wey Discource Print Print Pr	TR         TD/KD         CC         TR         12/01/18           Internal Project No.         60547200         60547200         Scale @ A3         1:75,000         SW
Productive Very Manar Productive Very Maddle Very Maddle Very Very Very Very Very Very Very Ver	TR         TD(KD)         CC         TR         12/01/18           Internal Project No.         60547200         5000000000000000000000000000000000000
Tradewn Brisdown Source and the Manor Monorcha Wey Dimstate Print Wey Dimstate Print Wey Dimstate Print Wey Dimstate Print Wey Dimstate Print Wey Discource Print Print Pr	TR         TD/KD         CC         TR         12/01/18           Internal Project No.         60547200         60547200         50000         5000         5000
Them Firstown of Middle And	TR         TD(KD)         CC         TR         12/01/18           Internal Project No.         60547200         60547200         500 <t< th=""></t<>
There Firstown in Middle year west	TR         TD/KD         CC         TR         12/01/18           Internal Project No.         60547200         60547200         5000000000000000000000000000000000000
Production of the second secon	TR DIKD CC TR 12/01/18 Internal Project No. 60547200 Scale @ A3 1:75,000 This Boccuntent rives desup prepared puresulant To AND Subject To THE TERMS of Accional sphorithmetrit by this culture that the contractive that the scale of the sphere prepared puresulant to AND Subject To THE TEMS of Accional sphorithmetrit by this culture that the contractive that the scale of the sphere prepared by the scale of the sphere prepared puresulation of Provided to Andread Scale of the sphere prepared pure that the sphere prepared pure to the scale of the sphere prepared pure to the scale prepared pure to the sphere prepared
Production of the second secon	TR         TD(KD)         CC         TR         12/01/18           Internal Project No. 60547200         60547200         Scale @ A3         1:75,000         Zone         Swale           This Document Has Been Prepared Puresularit To And Subject To THE TEMBS of Accord is Appointment By ITS Cleffer Accord Accelerations For Lubelity For Any Use of THIS Document To THE THAN BY ITS ORIGINAL CLEHY OF ROMANY USE of THIS DOCUMENT OTHER THAN BY ITS ORIGINAL CLEHY OF ROMANY OBJEC SPRESS AGreement To SUCH USE AND ONLY FOR THE PURPOSES FOR WHICH IT WAS PREPARED NO PROVIDED.           Highways England Tample Quay House 2 The Square, Temple Quay Bristol BS1 6HA         Taming Number Highways England PIN         Originator         I/Volume
Production of the second secon	TR TOKO CC TR 12/01/18 Internal Project No. 60547200 Scale @ A3 1:75,000 Cone SW This Document Has Been PREPARED PURSUANT TO AND SUBJECT TO THE TEMMS OF ACCOM SAPPOINTMENT BY ITS CURRENT TO SUCH USE, AND CURY OR THE PURPOSES FOR WHICH IT WAS PREPARED AND HOVBED CURY FOR THE PURPOSES FOR WHICH IT WAS PREPARED AND HOVBED Tighte Quay House 2 The Square, Temple Quay Ensign BS1 BHA BCCOM + mace + WSP

