

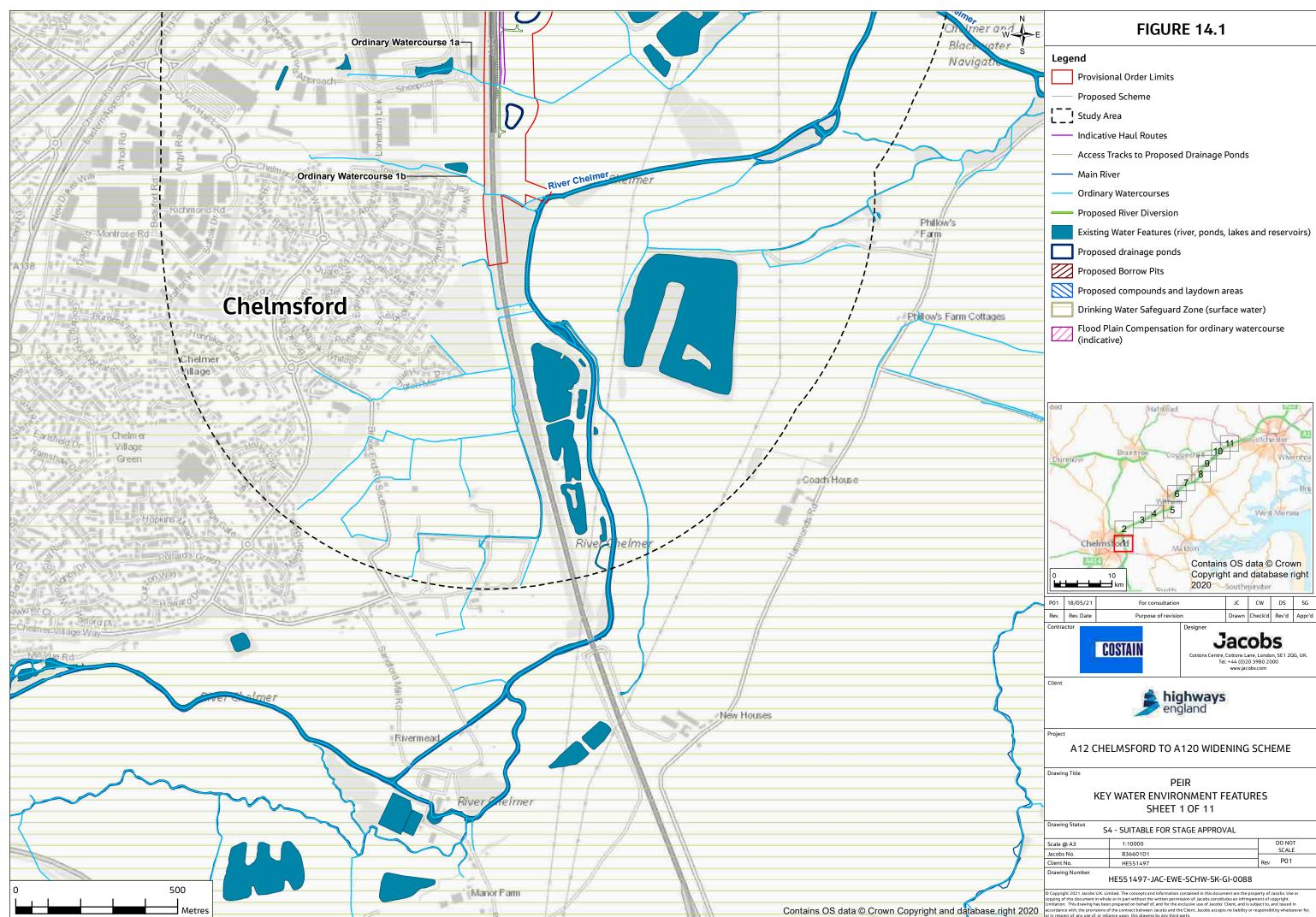
A12 Chelmsford to A120 widening scheme

CHAPTER 14 – ROAD DRAINAGE AND THE WATER ENVIRONMENT FIGURES SECTION 1 OF 3



PRELIMINARY ENVIRONMENTAL **INFORMATION REPORT**

Statutory consultation 2021



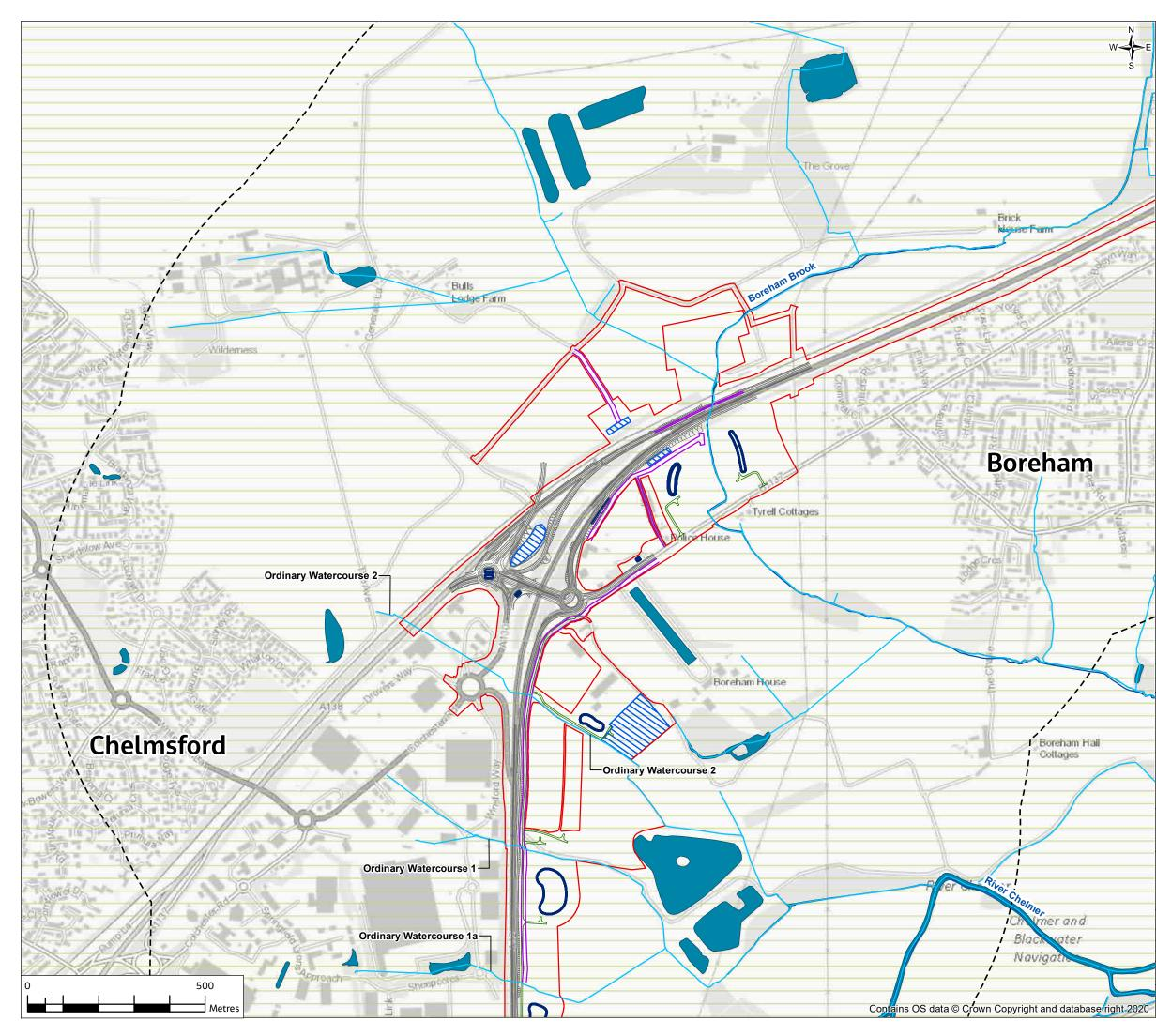
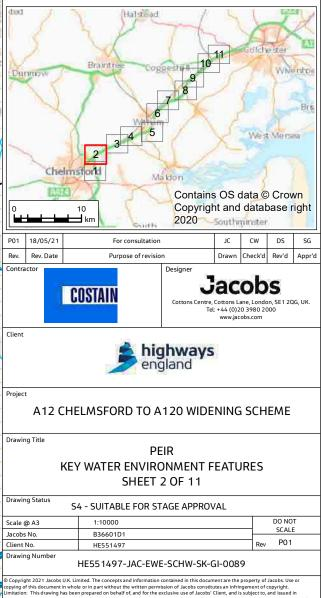


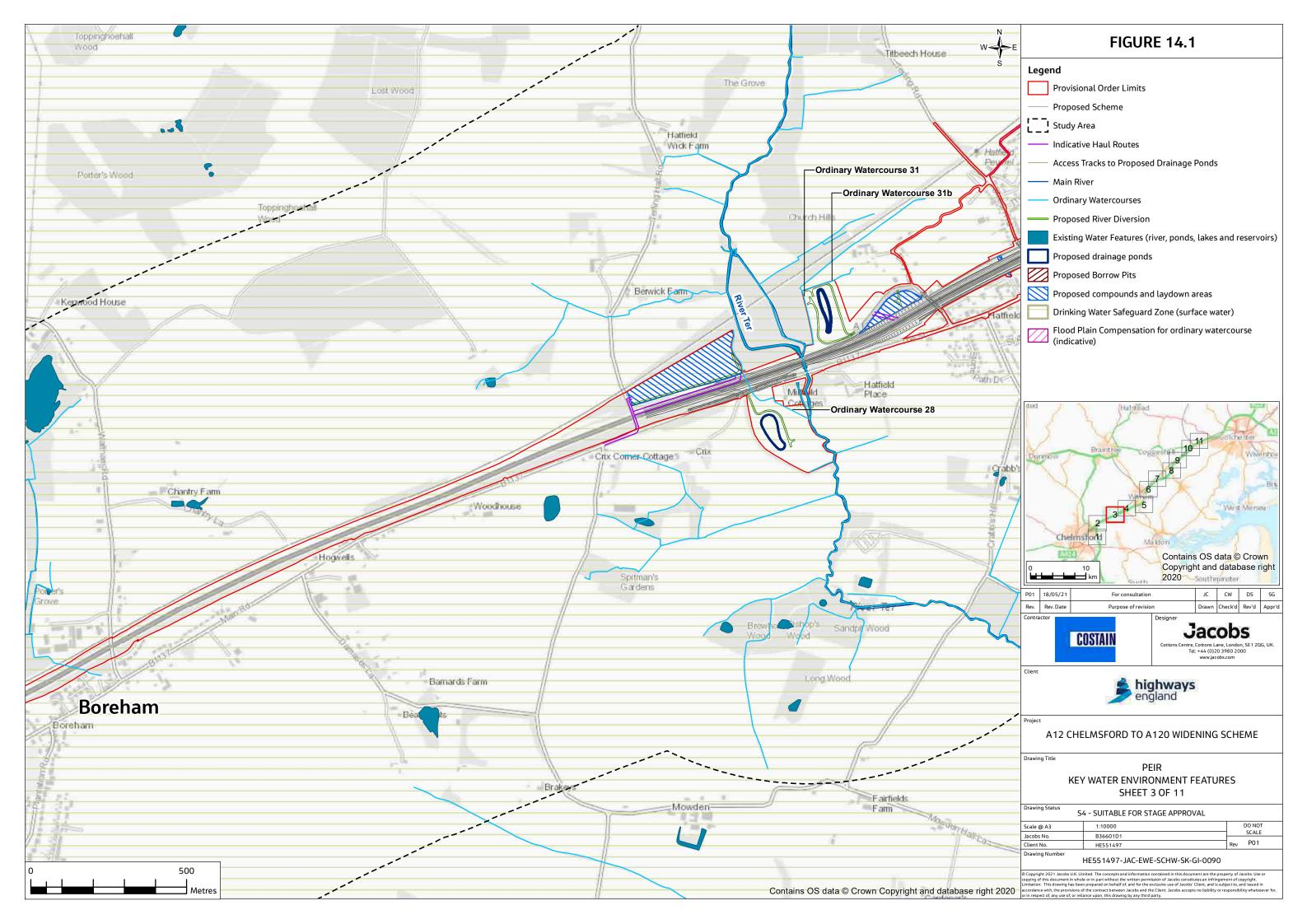
FIGURE 14.1

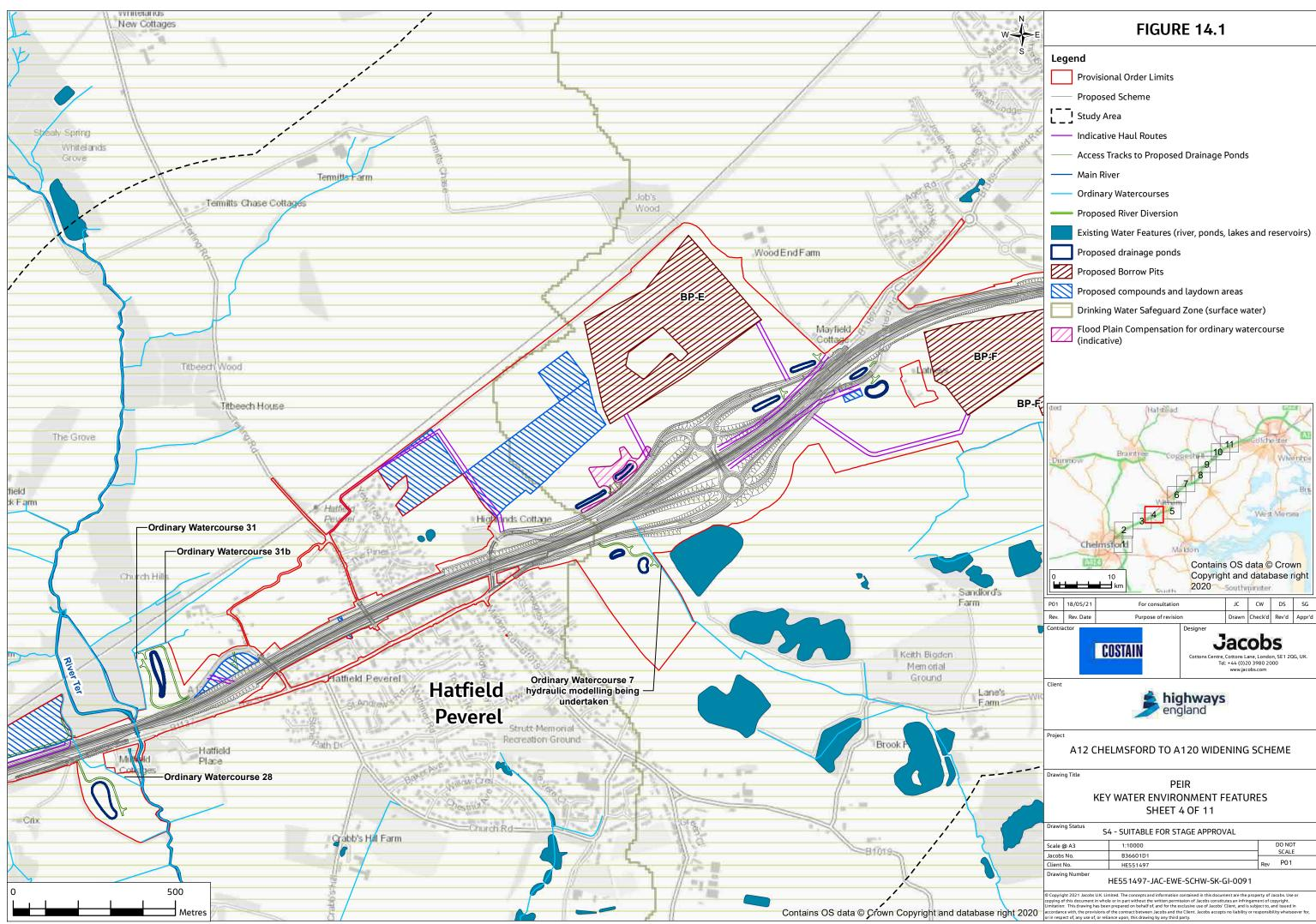
Legend

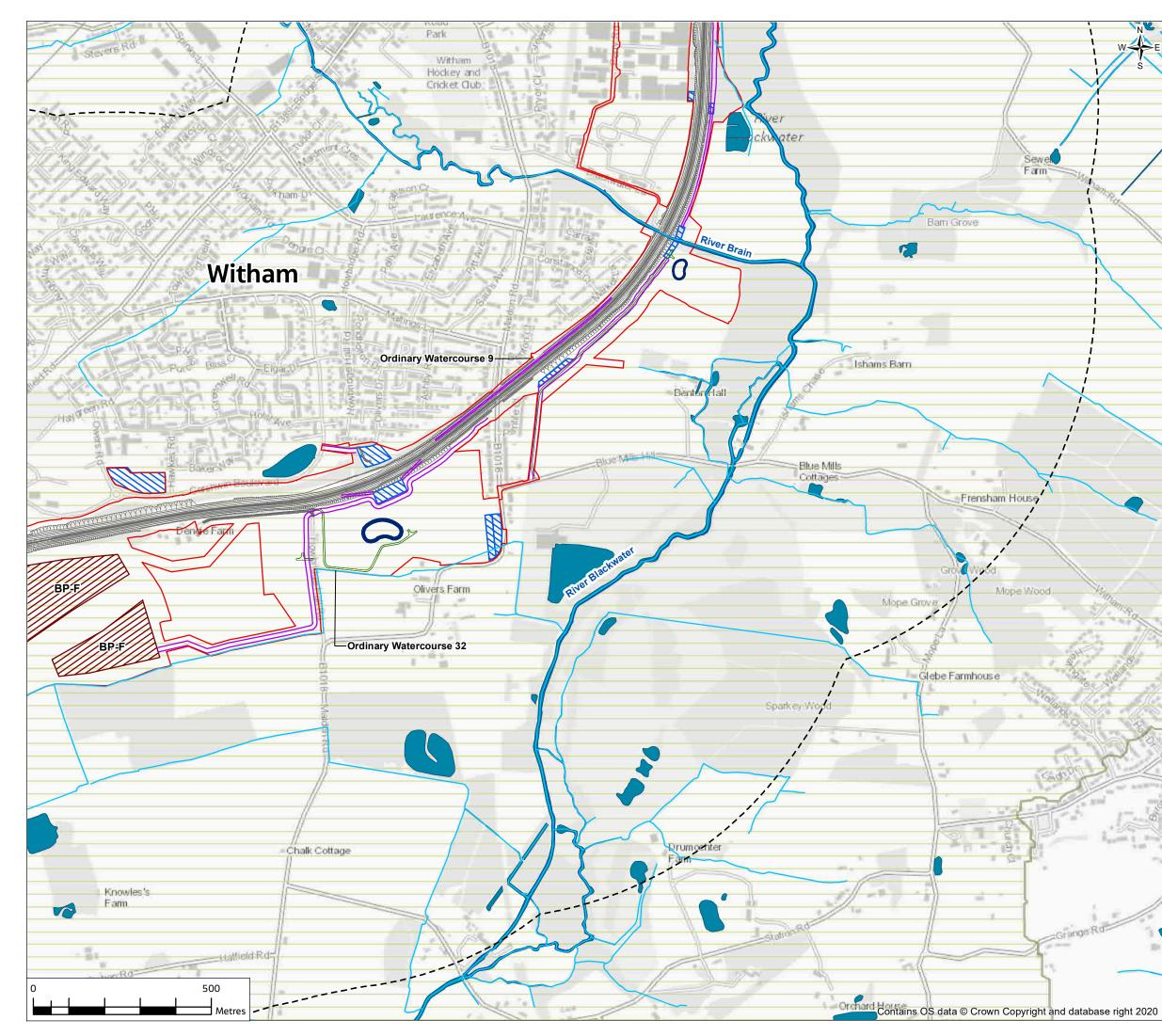
- Provisional Order Limits
 - Proposed Scheme
- Study Area
 - Indicative Haul Routes
 - Access Tracks to Proposed Drainage Ponds
 - Main River
 - Ordinary Watercourses
 - Proposed River Diversion
 - Existing Water Features (river, ponds, lakes and reservoirs)
 - Proposed drainage ponds
- Proposed Borrow Pits
- Proposed compounds and laydown areas
 - Drinking Water Safeguard Zone (surface water)
- Flood Plain Compensation for ordinary watercourse (indicative)

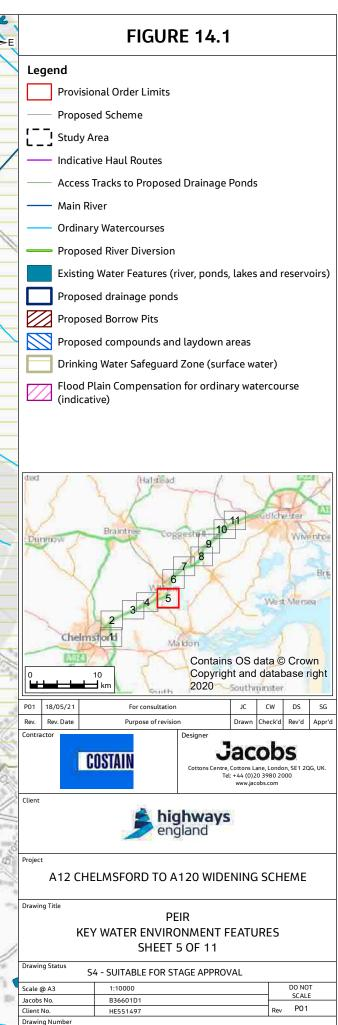


Opphysic document where on m part which use entities permission or account access an entingenemic to opphysical or part which use on the part which use of access Clean and is subject to, and is subject to and is used in accordance with the provisions of the contract between Jacobs and the Cleant. Jacobs accepts no liability or responsibility whatsoever a provision of or or relance upon, this drawing bay my third party.



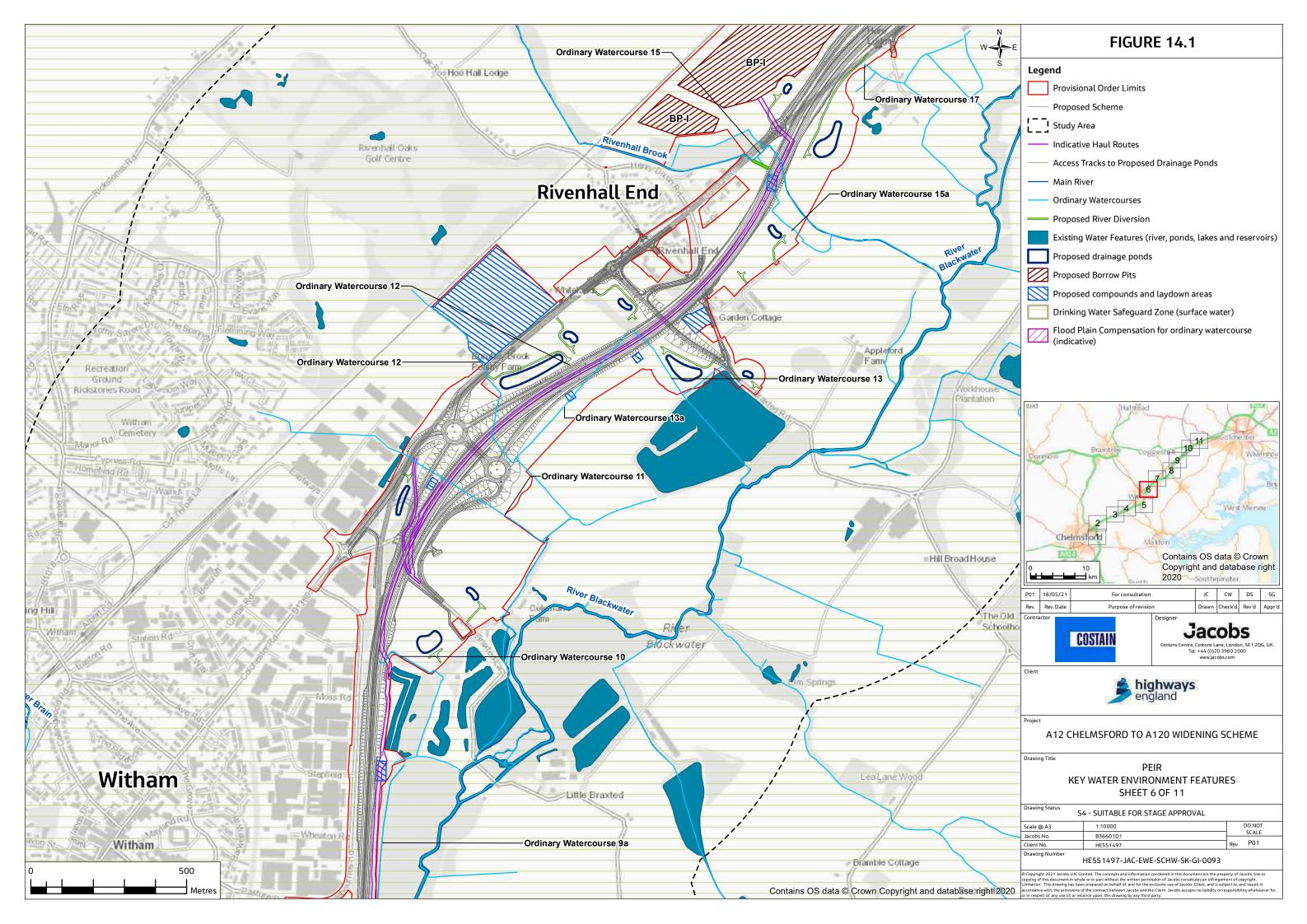


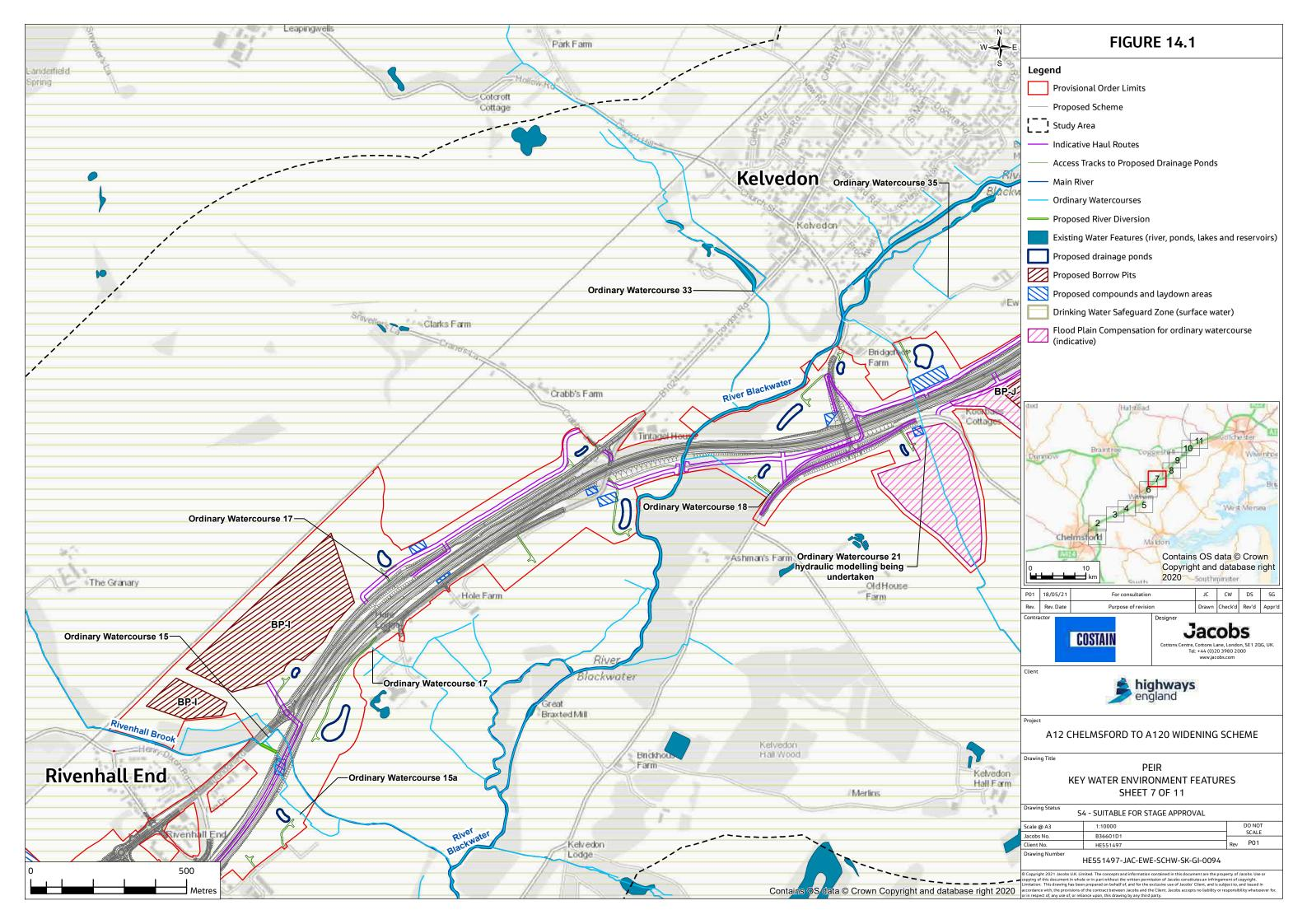


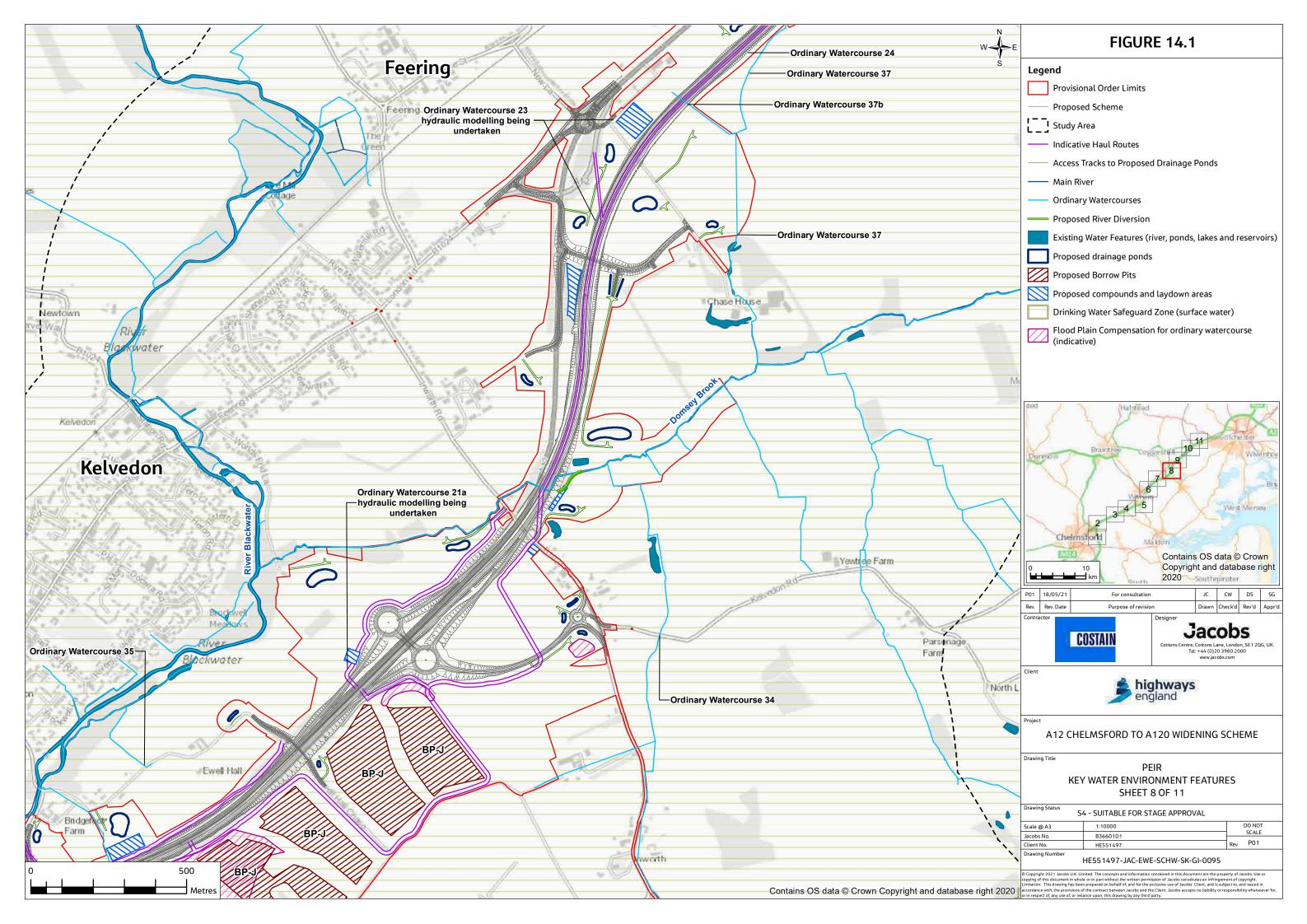


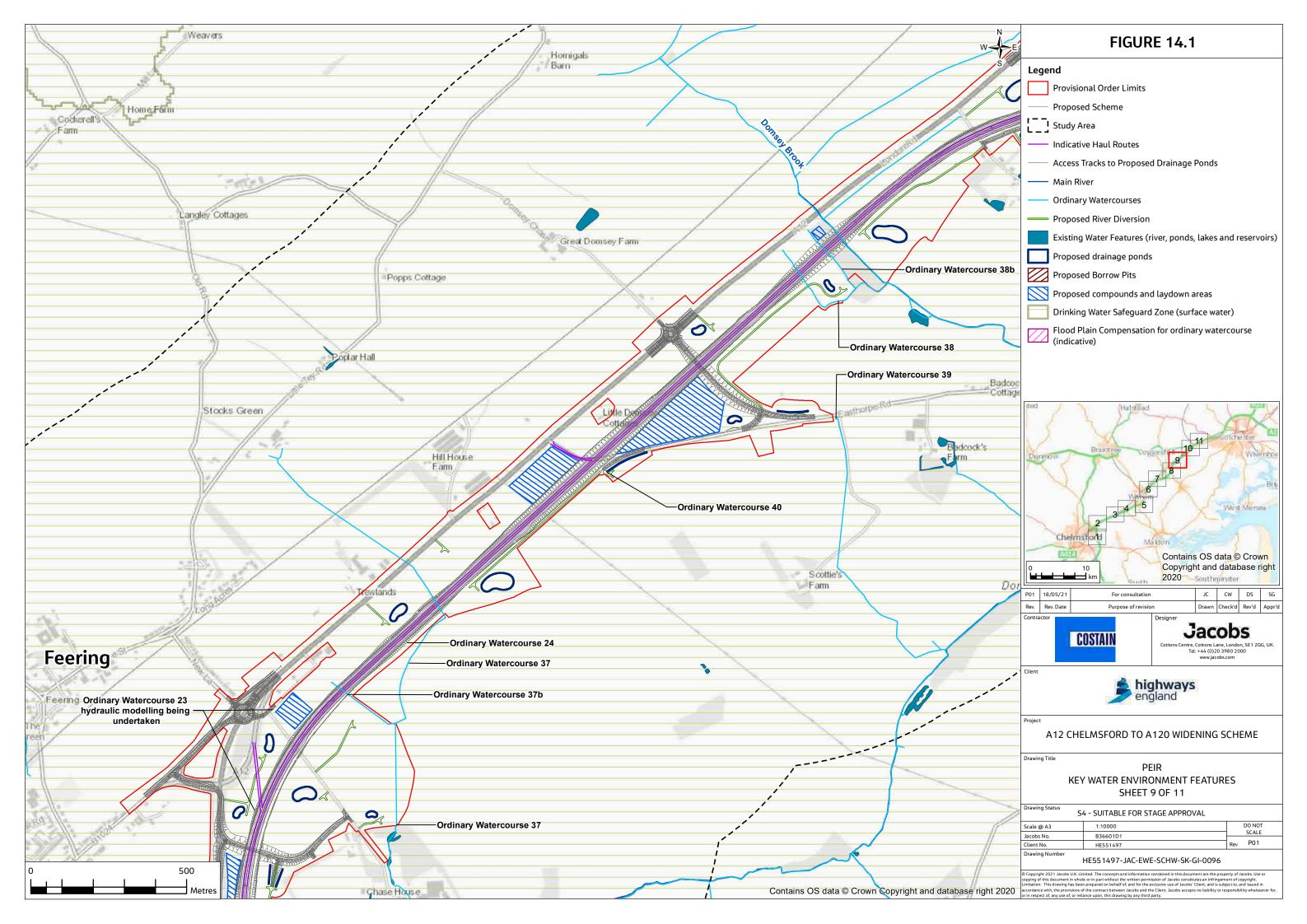
HE551497-JAC-EWE-SCHW-SK-GI-0092

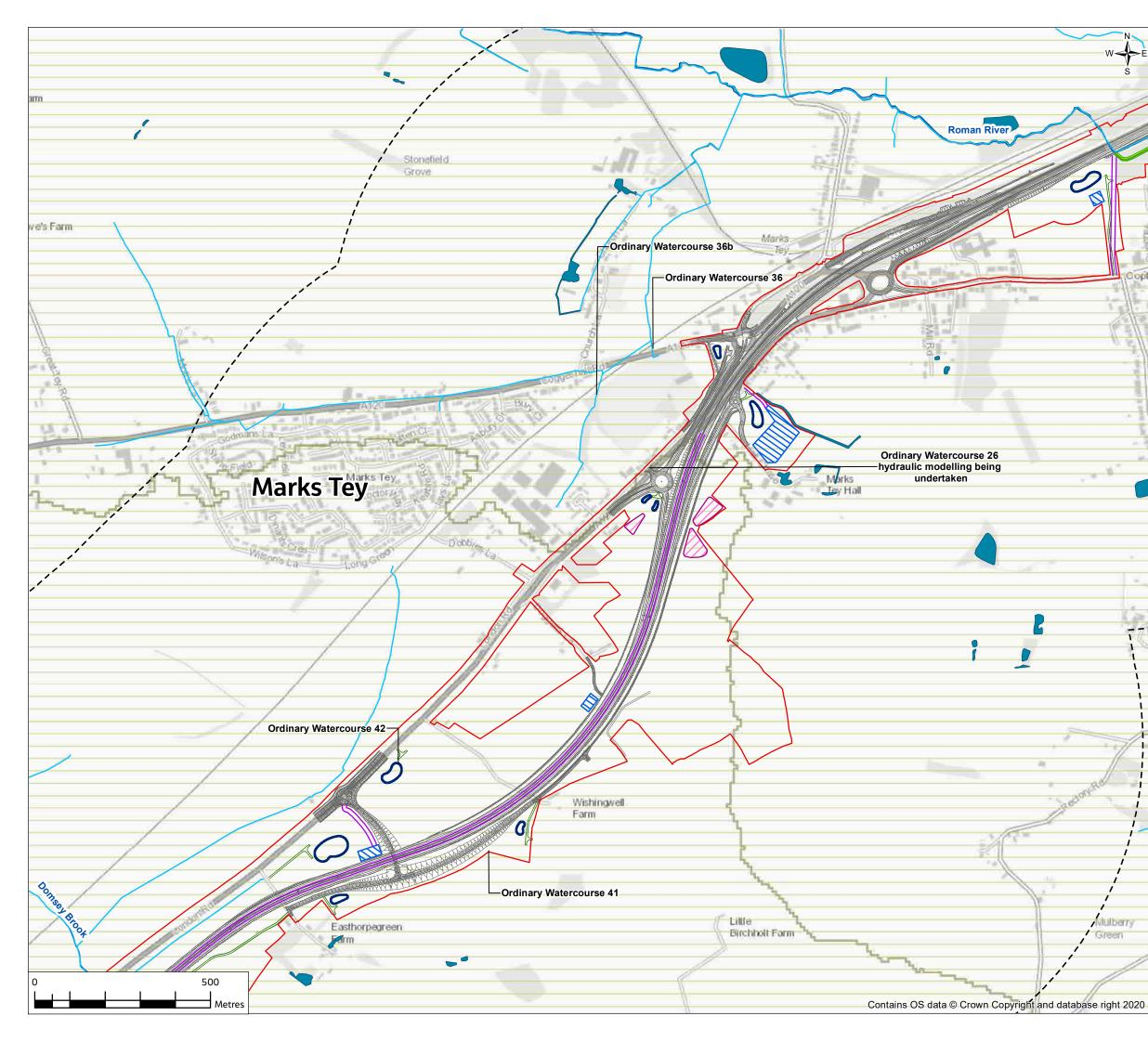
© Copyright 2021 Jacobs U.K. Limited. The concepts and information contained in this document are the property of Jacobs. Use or copying of this document in whole or in part without the written permission of Jacobs constitutes an infringement of copyright. Limitation: This drawing has been prepared on behalf of and for the exclusive use of Jacobs' Client, and is subject to, and issued in accordance with, the provisions of the contract between Jacobs and the Client. Jacobs accepts no liability or responsibility whatsoever for, or in respect of any use of or reliance upon, this drawing by any third party.















- Provisional Order Limits
- Proposed Scheme
- Study Area
 - Indicative Haul Routes
 - Access Tracks to Proposed Drainage Ponds
 - Main River
 - Ordinary Watercourses
- Proposed River Diversion
- Existing Water Features (river, ponds, lakes and reservoirs)
- Proposed drainage ponds
- Proposed Borrow Pits
- Proposed compounds and laydown areas
 - Drinking Water Safeguard Zone (surface water)
- Flood Plain Compensation for ordinary watercourse (indicative)

