

A12 Chelmsford to A120 widening scheme

TR010060

DEVELOPMENT CONSENT ORDER CHANGE APPLICATION CONSULTATION

Map Book 4: B1023 Flood Mitigation and Drainage
Part 2 of 2

Rule 113 and 114

Infrastructure Planning (Examination Procedure)
Regulations 2010

## A12 Chelmsford to A120 widening scheme guide to map book

The six map books prepared for this consultation contain plans of the proposed scheme under the following headings:

- Map Book 1: Junction 19 Slip Road
- Map Book 2: Anglian Water Pumping Station (Bury Lane, Hatfield Peverel)
- Map Book 3: Replacement Land, Witham
- Map Book 4: B1023 Flood Mitigation and Drainage
- Map Book 5: B1023 Roundabout
- Map Book 6: Junction 25

These plans show the changes we have made since our Development Consent Order (DCO) application was accepted for examination in 2022 and are published for the purposes of the consultation on the proposed changes. The proposals are therefore subject to change due to consultation feedback and further design development.

Please read these plans in conjunction with the consultation brochure and technical notes, which provides further information on the consultation and how to respond.

Each map book shows the plans that have been updated to capture the proposed changes in that area. For example, Map Book 1 shows the changes around the junction 19 slip road and Map Book 6 shows the changes around junction 25.

The Streets, Rights of Way and Access Plans also now show Limits of Deviation (LoD) for walking, cycling and horse riding (WCH) routes. The LoD are based on the LoD shown on the Works Plans. This amendment to the Streets, Rights of Way and Access plans will help to illustrate the flexibility we have during detailed design to refine the design of WCH routes within the remit of the Order.

## Map Book 4: B1023 Flood Mitigation and Drainage

As a result of additional information available to the project such as site surveys and investigations, it is now proposed to reduce the amount of flood compensation and attenuation pond works alongside the B1023. As a result of the new design, there has been a reduction in the number of drainage ponds from four down to two. Further the number of flood mitigation areas has reduced from seven down to four, and of those four two have also reduced in size.

A list of plans that have been updated to show this change is included in the Schedule of

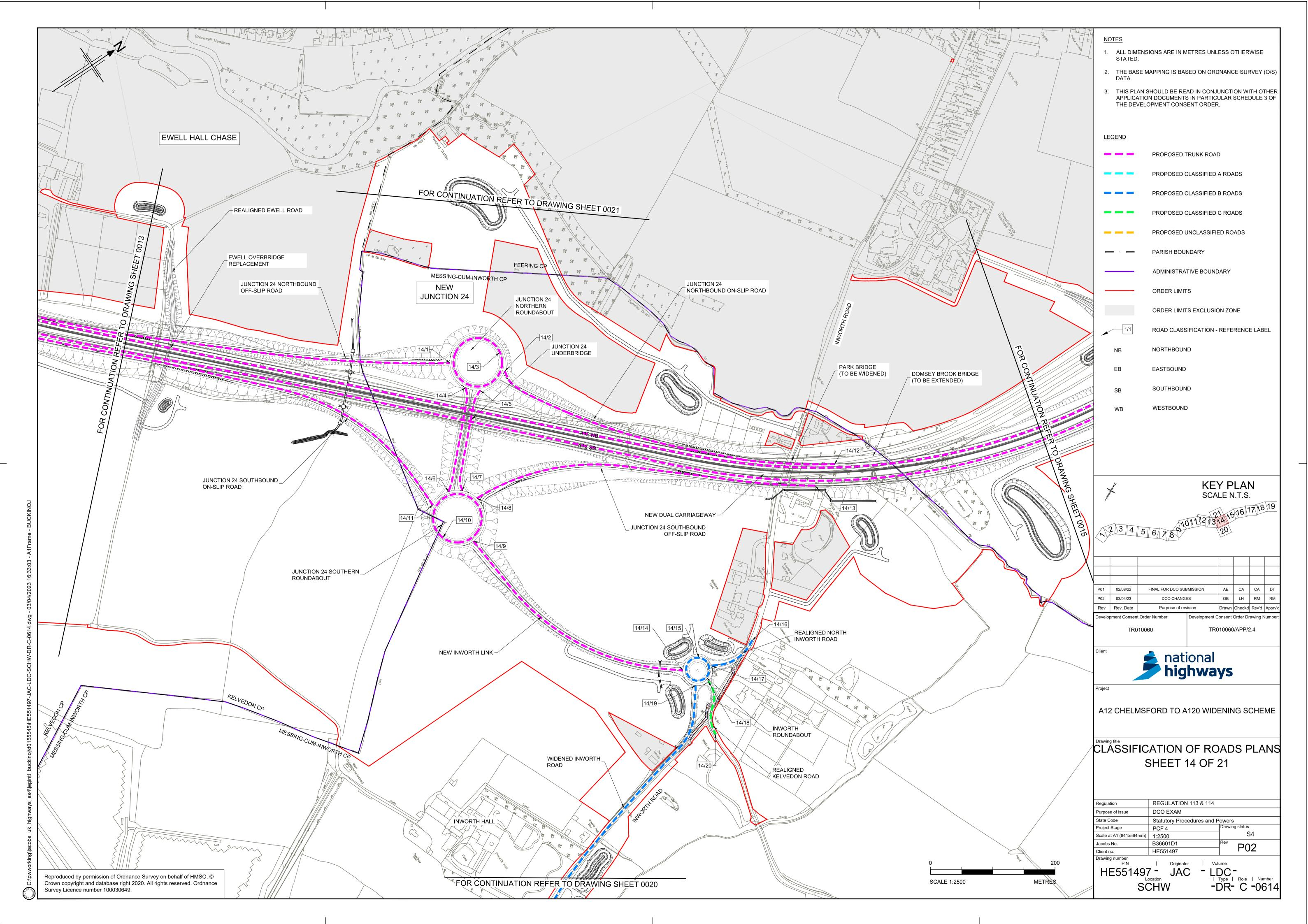
Plans on the following page.

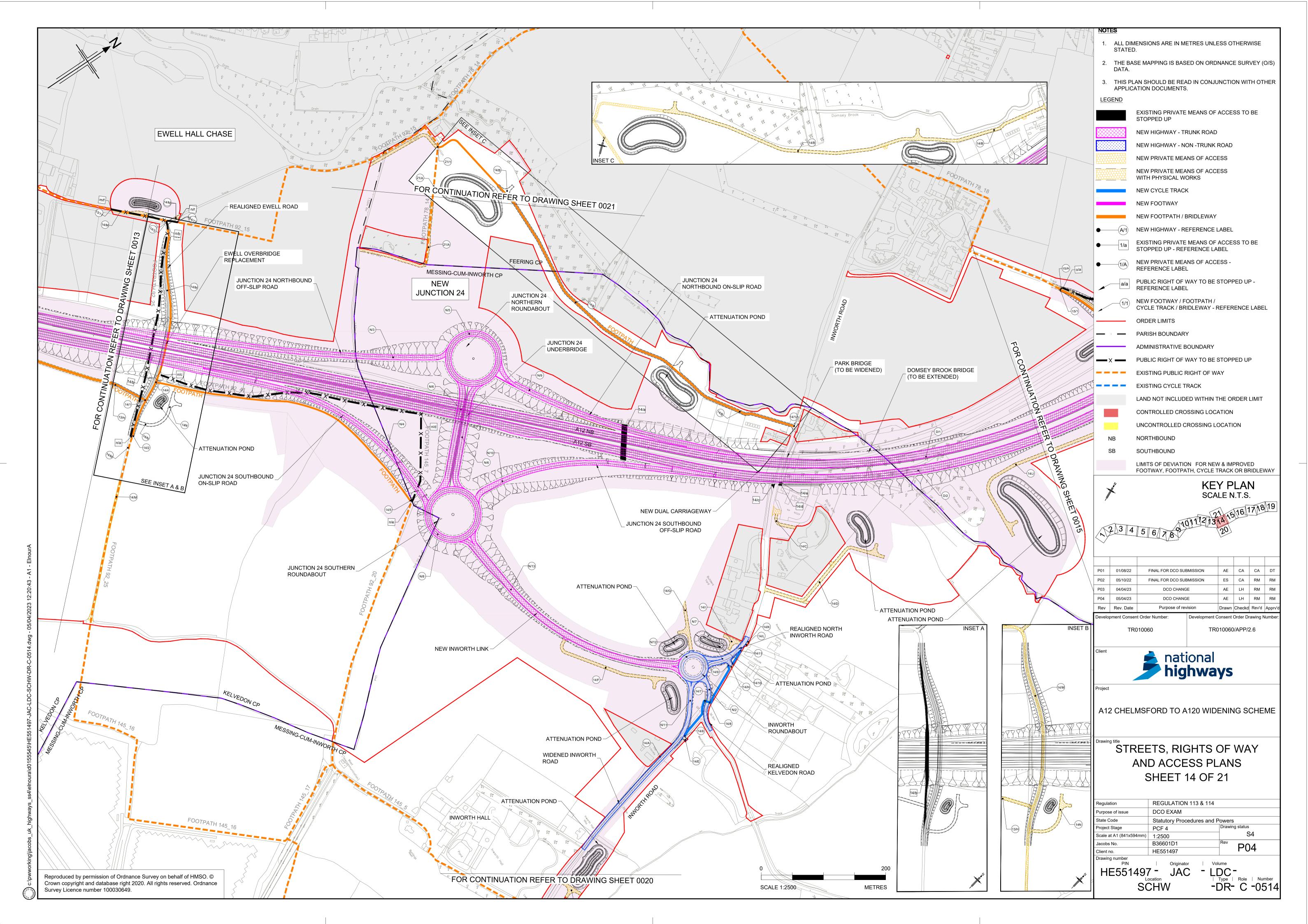
Map Book 4 consists of two parts with the drawings in each part indicated in the table as follows:

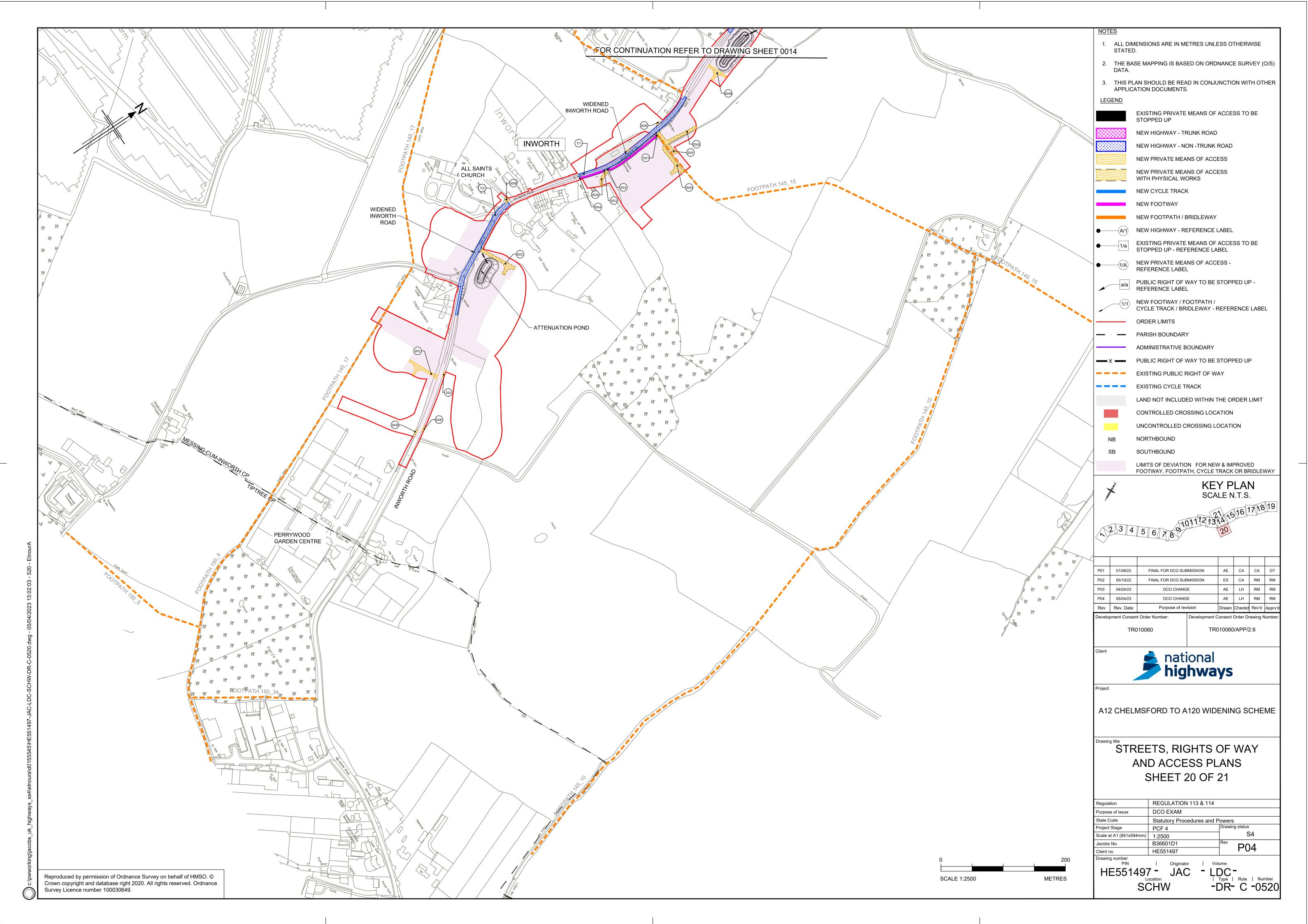
- Map Book 4 Part 1
- Map Book 4 Part 2

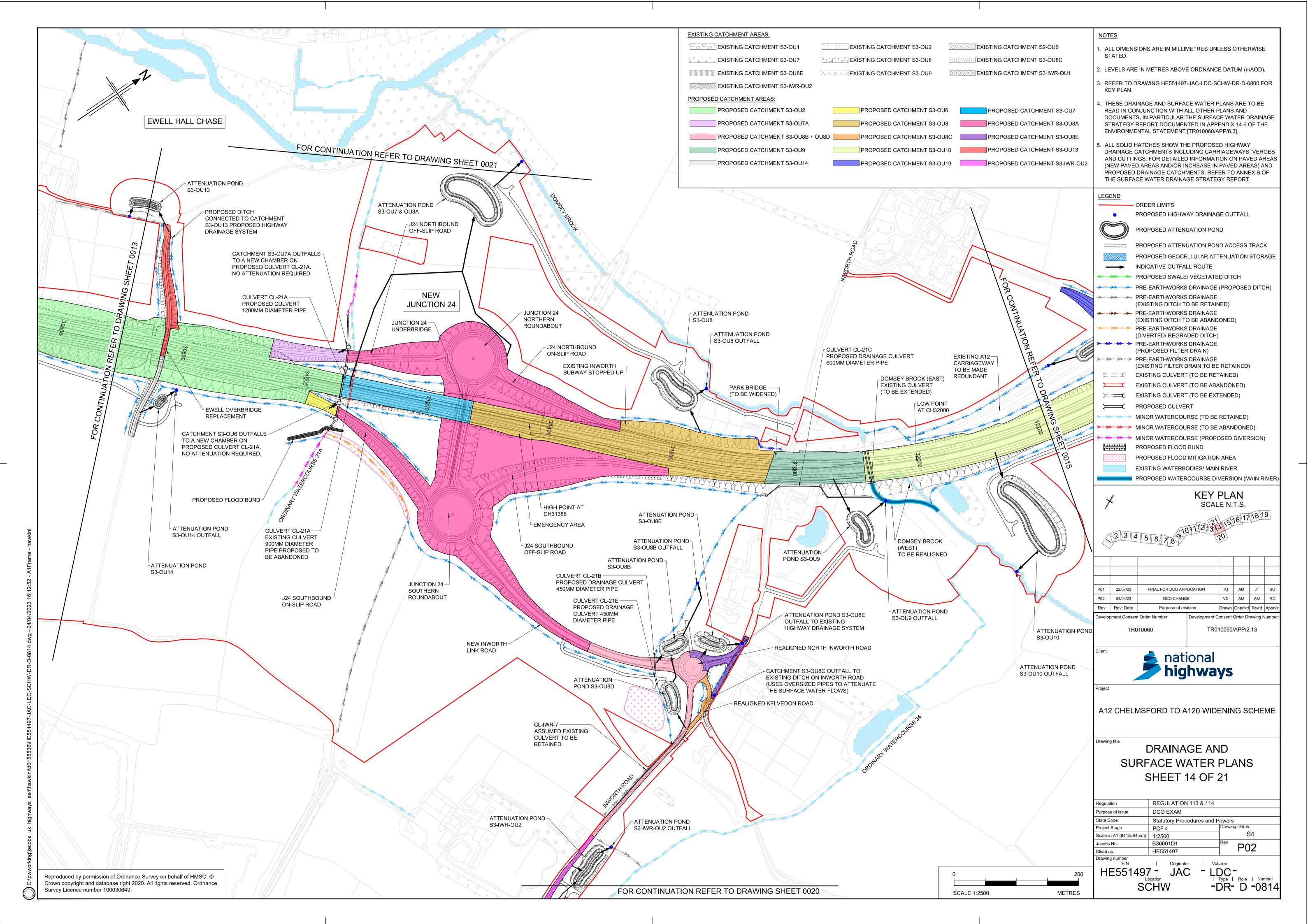
Drawing Number	Drawing Title	Revision
PART 1		
HE551497-JAC-LDC- SCHW-DR-C-0010	General Arrangement Plans Key Plan	P01
HE551497-JAC-LDC- SCHW-DR-C-0020	General Arrangement Plans Legend	P02
HE551497-JAC-LDC- SCHW-DR-C-0034	General Arrangement Plans Ch. 30700 to Ch. 32200 Sheet 14 of 21	P02
HE551497-JAC-LDC- SCHW-DR-C-0040	General Arrangement Plans Ch. 18300 to Ch. 19600/20000 Sheet 20 of 21	P02
HE551497-JAC-LDC- SCHW-DR-C-0922	DCO Works Plans Legend	P03
HE551497-JAC-LDC- SCHW-DR-C-0914	DCO Works Plans – Permanent Works Sheet 14 of 21	P02
HE551497-JAC-LDC- SCHW-DR-C-0920	DCO Works Plans – Permanent Works Sheet 20 of 21	P02
HE551497-ARD-LDC- SCHW-DR-X-0314	Land Plans Sheet 14 of 21	P03
HE551497-ARD-LDC- SCHW-DR-X-0320	Land Plans Sheet 20 of 21	P03
HE551497-JAC-LDC- SCHW-DR-C-0114	Traffic Regulation Measures Speed Limits Sheet 14 of 21	P02
HE551497-JAC-LDC- SCHW-DR-C-0214	Traffic Regulation Measures Movement Restrictions Sheet 14 of 21	P02
HE551497-JAC-LDC- SCHW-DR-C-0314	Revocation of Existing Traffic Orders Sheet 14 of 21	P02
PART 2		
HE551497-JAC-LDC- SCHW-DR-C-0614	Classification of Roads Plans Sheet 14 of 21	P02
HE551497-JAC-LDC- SCHW-DR-C-0514	Streets, Rights of Way and Access Plans Sheet 14 of 21	P04
HE551497-JAC-LDC- SCHW-DR-C-0520	Streets, Rights of Way and Access Plans Sheet 20 of 21	P04

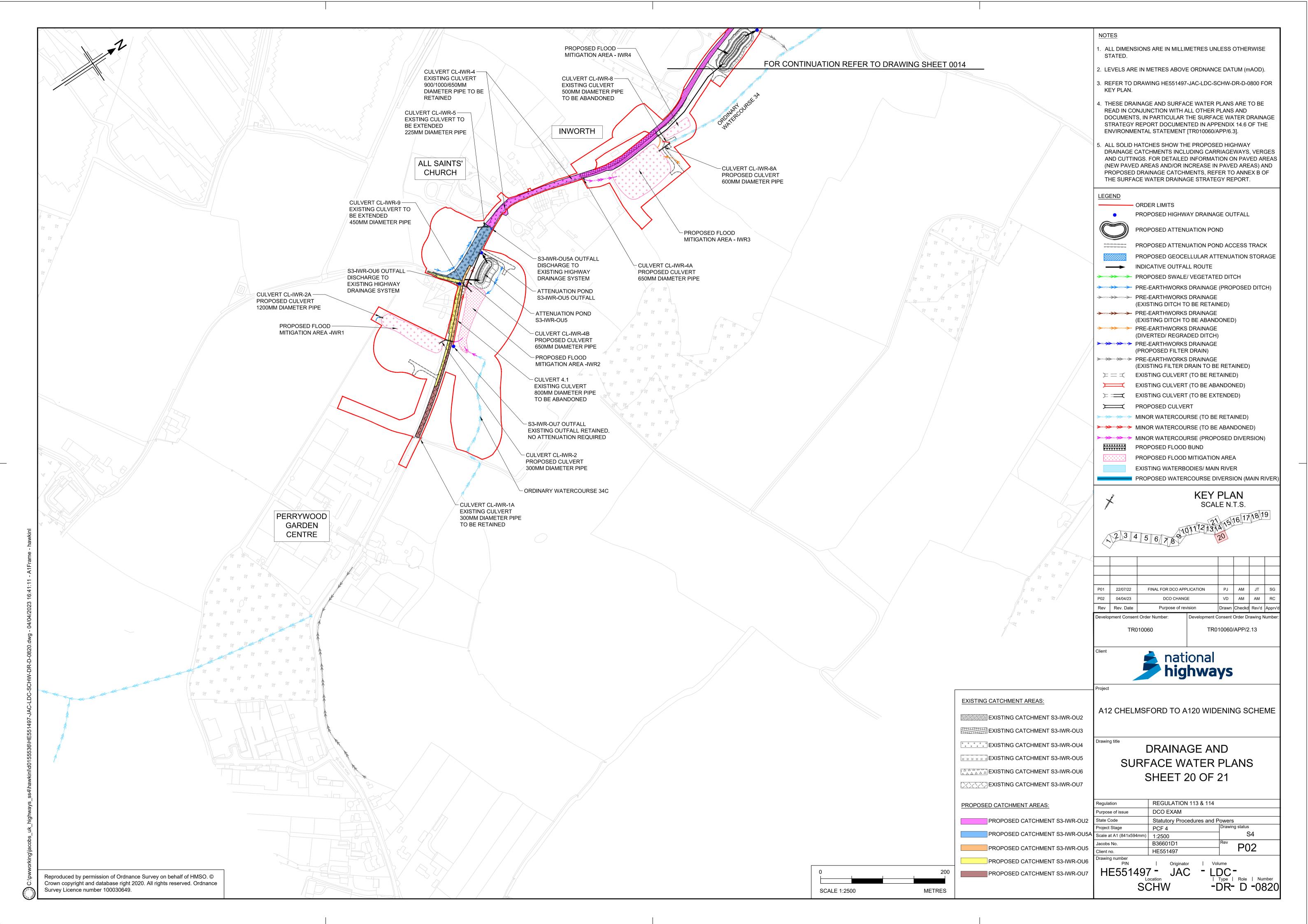
Drawing Number	Drawing Title	Revision
PART 2		
HE551497-JAC-LDC- SCHW-DR-D-0814	Drainage and Surface Water Plans Sheet 14 of 21	P02
HE551497-JAC-LDC- SCHW-DR-D-0820	Drainage and Surface Water Plans Sheet 20 of 21	P02
HE551497-JAC-LDC- SCHW-DR-L-0120	Retained and Removed Vegetation Plans Ch. 18300 to Ch. 19600/20000 Sheet 20 of 21	P03
HE551497-JAC-LDC- SCHW-DR-L-0220	Environmental Statement Environmental Masterplan Ch. 18300 to Ch. 19600/20000 Sheet 20 of 21	P03

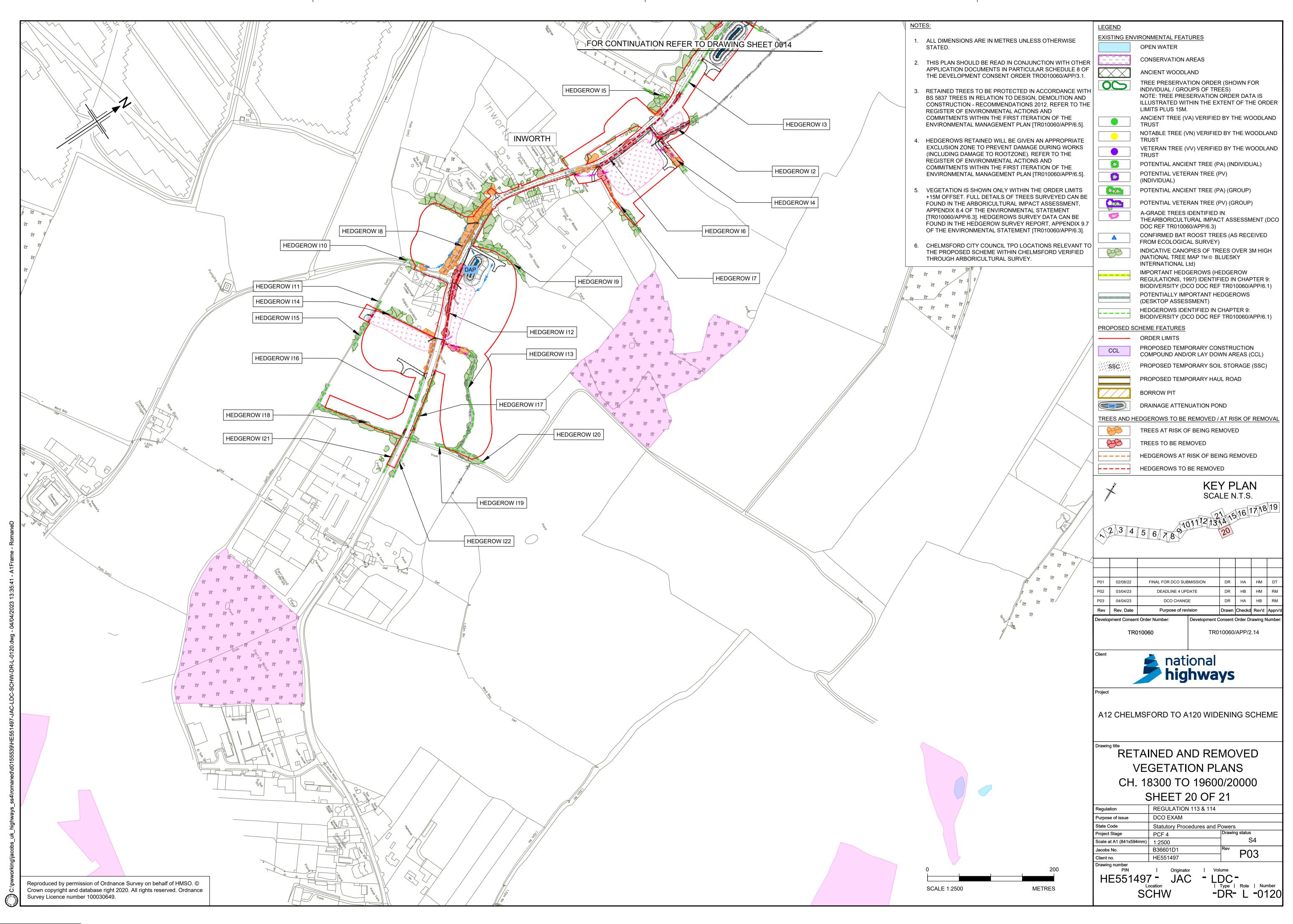




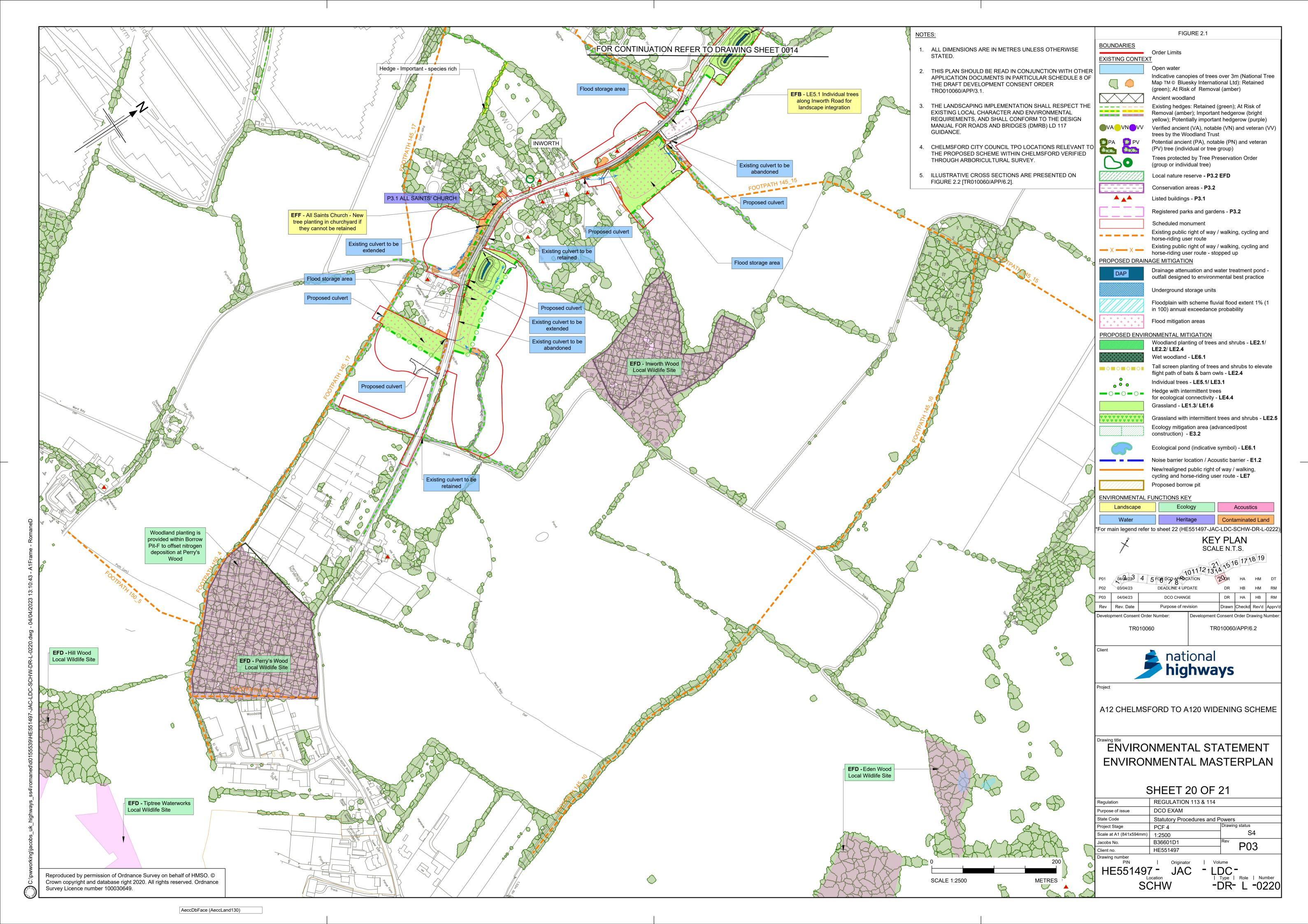








AeccDbFace (AeccLand130)



© Crown copyright 2021.

You may re-use this information (not including logos) free of charge in any format or medium, under the terms of the Open Government Licence. To view this licence: visit www.nationalarchives.gov.uk/doc/open-government-licence/write to the Information Policy Team, The National Archives, Kew, London TW9 4DU, or email psi@nationalarchives.gsi.gov.uk.

Mapping (where present): © Crown copyright and database rights 2021 OS 100030649. You are permitted to use this data solely to enable you to respond to, or interact with, the organisation that provided you with the data. You are not permitted to copy, sub-licence,

This document is also available on our website at <a href="www.highwaysengland.co.uk">www.highwaysengland.co.uk</a> For an accessible version of this publication please call **0300 123 5000** and we will

If you have any enquiries about this publication email <a href="info@highwaysengland.co.uk">info@highwaysengland.co.uk</a> or call 0300 123 5000\*. Please quote the Highways England publications code PR48/21.

\*Calls to 03 numbers cost no more than a national rate call to an 01 or 02 number and must count towards any inclusive minutes in the same way as 01 and 02 calls.

These rules apply to calls from any type of line including mobile, BT, other fixed line or payphone. Calls may be recorded or monitored.

Highways England Company Limited registered in England and Wales number 09346363

Registered office Bridge House, 1 Walnut Tree Close, Guildford GU1 4LZ

distribute or sell any of this data to third parties in any form.